

MEMBERSHIP: Councillors J Black, L Burns, S Chowdhury, M Dickerson, V Etheridge, J Gough, R Ivey, D Mahon, P Wells and M Wright.

The meeting is scheduled to commence at 5.30pm.

Page

2

19

- IPEC23/8 LEAVE OF ABSENCE (ID23/734)
- IPEC23/9 CONFLICTS OF INTEREST (ID23/735)
- IPEC23/10 BUILDING SUMMARY MARCH 2023 (ID23/565) The Committee had before it the report dated 31 March 2023 from the Director Development and Environment regarding Building Summary - March 2023.

IPEC23/11 DRAFT DEVELOPMENT CONTROL PLAN - BINDARI ESTATE (ID23/659) The Committee had before it the report dated 29 March 2023 from the Growth Planner regarding Draft Development Control Plan -Bindari Estate.



REPORT: Building Summary - March 2023

DIVISION: REPORT DATE: TRIM REFERENCE:

Development and Environment 31 March 2023 ID23/565

EXECUTIVE SUMMARY

Purpose	Provide review and	d update
Issue	 approvals for th The number of to date stands a Both the tota applications de 	view of the number and type of development the Dubbo Regional Local Government Area (LGA) 'total number of dwellings' approved in the year at 340. In volume and total value of development termined in the year to date exceed the values and ing period in 2022.
Reasoning	 Provide specific residential development 	lating to approved Development Applications. statistics of the number of dwellings and other elopment approved. rative data for corresponding period.
Financial Implications	Budget Area	There are no financial implications arising from this report.
Policy Implications	Policy Title	There are no policy implications arising from this report.

STRATEGIC DIRECTION

The Towards 2040 Community Strategic Plan is a vision for the development of the region out to the year 2040. The Plan includes six principle themes and a number of objectives and strategies. This report is aligned to:

Theme:	1 Housing
CSP Objective:	1.1 Housing meets the current and future needs of our community
Delivery Program Strategy:	1.1.1 A variety of housing types and densities are located close to appropriate services and facilities
Theme:	3 Economy
CSP Objective:	3.3 A strategic framework is in place to maximise the realisation of economic development opportunities for the region
Delivery Program Strategy:	3.3.1 Land is suitably zoned, sized and located to facilitate a variety of development and employment generating activities

RECOMMENDATION

That the report of the Director Development and Environment, dated 31 March 2023, be noted.

Stephen Wallace Director Development and Environment SW Director Development and Environment

REPORT

Consultation

DRC's Statutory Planning and Building and Development Certification staff assess Development Applications in accordance with Section 4.15 of the *Environmental Planning and Assessment Act 1979* and consult in accordance with Council's adopted Community Participation Plan.

Resourcing Implications

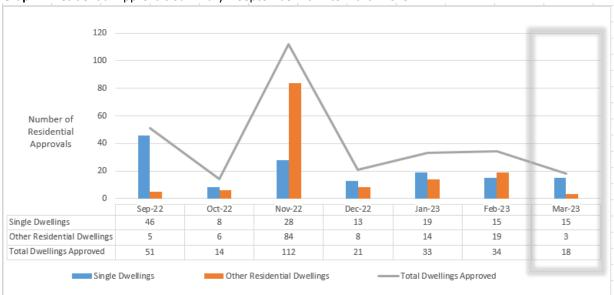
Council employ staff to receipt, lodge, assess, determine and monitor compliance of the determinations referred to in this report.

Building Summary

Provided, for information, are the latest statistics (as at the time of production of this report) for development and complying development approvals for Dubbo Regional Council.

1. <u>Residential Building Summary</u>

Dwellings and other residential developments approved during March 2023, and for comparison purposes, the six month prior are shown in graph 1.



Graph 1: Residential Approvals Summary – September 2022 to March 2023

A summary of residential approvals for financial years from 2013-2014 are shown in graph 2. The graph also includes both an actual and a projected figure for the financial year to date.

INFRASTRUCTURE, PLANNING AND ENVIRONMENT COMMITTEE 13 APRIL 2023

IPEC23/10

Graph2: Residential Approvals Summary – Comparative Financial Years



For consistency with land use definitions included in the Local Environmental Plan (LEP), residential development has been separated into 'Single Dwellings' (defined in the LEP as 'dwelling house') and 'Other residential development' (comprising 'dual occupancies', 'secondary dwellings', 'multi dwelling housing', 'seniors housing', 'shop top housing' and 'residential flat buildings').

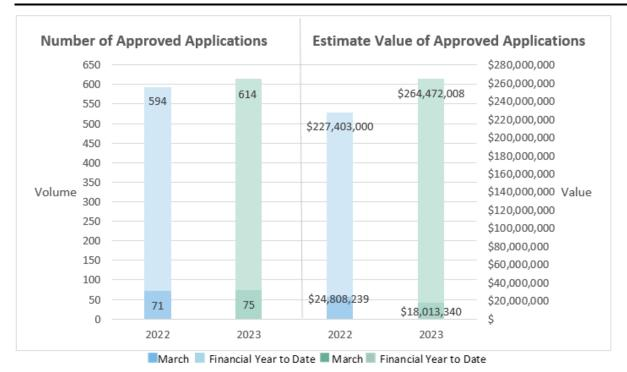
These figures include development applications approved by private certifying authorities (in the form of Complying Development Certificates).

A summary of residential approvals for the former Dubbo City Council area since 2013-2014 is included in **Appendix 1.** However, it should be noted that the figures from July 2017 onwards include the approvals within the former Wellington Local Government Area as a consequence of the commencement of the merged application system.

2. <u>Approved Development Applications</u>

The total number of approved Development Applications (including Complying Development Certificates) for March 2023, and a comparison with figures 12 months prior and the total for the respective financial years to date, are as follows:

INFRASTRUCTURE, PLANNING AND ENVIRONMENT COMMITTEE 13 APRIL 2023



IPEC23/10

A summary breakdown of the figures is included in **Appendices 2-9**.

3. <u>Online Application Tracking</u>

All development applications, construction certificates and complying development certificates are tracked online and can be accessed at any time. A link is available on Councillor iPads for assistance (https://planning.dubbo.nsw.gov.au/Home/Disclaimer).

What information is available?

- All development applications, construction certificates and complying development certificates submitted from 1 November 2015 will provide access to submitted plans and supporting documents as well as tracking details of the progress of the application.
- More limited information is provided for applications submitted from 1 January 2001 to 31 October 2015.
- Occupation certificates (where issued) are provided from 2010.

What information is not available?

- Application forms.
- Documentation associated with privately certified applications.
- Internal assessment reports.

The information included in this report is provided for notation.

APPENDICES:

- **1** Building Summary March 2023
- **2** Approved Applications 1 March 2023 to 31 March 2023
- **3** Approved Applications 1 March 2022 to 31 March 2022
- 4. Approved Applications 1 July 2022 to 31 March 2023
- **5** Approved Applications 1 July 2021 to 31 March 2022

STATISTICAL INFORMATION ON SINGLE DWELLINGS AND OTHER RESIDENTIAL DEVELOPMENTS

	JUL	AUG	SEPT	OCT	NOV	DEC	JAN	FEB	MAR	APR	MAY	JUN	TOTAL
2013/2014													
Single Dwellings	23	17	25	20	14	15	19	10	18	14	19	14	208
Other Residential Developments	0	1	1	0	0	1	4	2	1	2	0	3	15
(No of units)	0	2	2	0	0	2	46	1	2	4	0	6	65
2014/2015													
Single Dwellings	19	34	19	21	13	16	14	12	20	19	15	20	222
Other Residential Developments	3	1	6	5	6	12	0	4	2	1	9	5	54
(No of units)	6	2	31	50	6	21	0	87	4	1	25	10	243
2015/2016													
Single Dwellings	27	20	26	19	21	26	19	14	16	17	17	22	244
Other Residential Developments	6	8	8	4	1	3	3	3	3	5	3	8	55
(No of units)	50	98	12	7	2	5	18	4	5	14	6	23	244
2016/2017													
Single Dwellings	24	13	17	18	12	21	16	18	18	14	18	36	225
Other Residential Developments	8	5	7	4	6	5	3	2	1	5	4	7	57
(No of units)	10	10	13	7	10	16	6	75	2	8	13	14	184
2017/2018													
Single Dwellings	26	21	13	12	16	19	4	22	16	21	22	16	208
Other Residential Developments	6	9	2	1	9	1	5	5	11	1	3	5	58
(No of units)	11	16	3	2	16	2	8	5	23	2	3	9	100
2018/2019													
Single Dwellings	15	26	13	7	17	8	19	5	8	11	19	6	154
Other Residential Developments	3	4	3	0	6	2	2	1	5	7	9	5	47
(No of units)	4	7	5	0	11	29	4	1	12	25	15	10	123
2019/2020													
Single Dwellings	16	11	8	18	27	14	4	5	10	8	8	8	137
Other Residential Developments	4	4	3	4	11	6	1	4	2	1	1	1	42
(No of units)	8	7	6	7	19	10	2	7	2	2	2	1	73

	JUL	AUG	SEPT	OCT	NOV	DEC	JAN	FEB	MAR	APR	MAY	JUN	TOTAL
2020/2021													
Single Dwellings	7	17	21	12	20	46	18	25	30	27	17	20	260
Other Residential Developments	5	2	5	6	3	15	2	6	5	5	7	9	70
(No of units)	7	4	11	10	4	35	5	10	8	9	47	14	164
2021/2022													
Single Dwellings	28	15	15	13	16	39	5	17	22	14	17	11	212
Other Residential Developments	8	6	2	4	5	7	7	8	4		2	4	57
(No of units)	12	28	3	6	13	11	9	15	6		3	5	111
2022/2023													
Single Dwellings	15	32	46	8	28	13	19	15	15				191
Other Residential Developments	4	3	3	4	9	4	7	13	2				49
(No of units)	7	3	5	6	84	8	14	19	3				149

Note 1. Single Dwellings = Single "Dwelling House'

Note 2. Other Residential Developments = Dual occupancies, secondary dwellings, multi dwelling housing, seniors housing, shop top housing and residential flat buildings

APPENDIX NO: 2 - APPROVED APPLICATIONS - 1 MARCH 2023 TO 31 MARCH 2023



ITEM NO: IPEC23/10

Livic Administration Building P.O. Box 81 Dubbo NSW 2830 T (02) 6801 4000 F (02) 6801 4259 ABN 53 539 070 928

 Print Date:
 3/04/2023

 Print Time:
 3:10:33PM

Approve by Dubbo Region		ment & Comp il and Private (
Development Type	Number of Applications	Est. \$	New Developments	Est. \$	Additions and Alterations	Est. \$	New Dwellings	New Lots
Alterations and additions to commercial	3	1,553,261			3	1,553,261		
Alterations and additions to industrial	1	208,000			1	208,000		
Alterations and additions to residential	6	1,766,799			6	1,766,799		
Balconies, decks patios terraces or ve	5	59,444	5	59,444				
Demolition	1	30,000			1	30,000		
Dwelling	15	8,847,751	15	8,847,751			15	
Farm buildings	1	76,500	1	76,500				
Garages carports and car parking spaces	4	88,146	4	88,146				
Group homes	1	868,500	1	868,500			2	
Health services facilities	1	43,258	1	43,258				
Industrial development	1	1,367,750	1	1,367,750				
Pools / decks / fencing	15	676,100	15	676,100				
Pub	1	60,000	1	60,000				
Recreational uses	2	250,000	2	250,000				
Secondary dwelling	1	125,000	1	125,000			1	
Shed	12	354,490	12	354,490				
Signage	2	10,000	2	10,000				
Stratum / community title subdivision	1	5,000						2
Subdivision of land	6	1,402,000						44
Take-away food and drink premises	1	50,000	1	50,000				
Business Premises	1	150,000			1	150,000		
Retail Premises	1	0	1					

F:\Authority\crystal\Applications\Approved Statistics LGA V1.0.rpt

Page 1

APPENDIX NO: 2 - APPROVED APPLICATIONS - 1 MARCH 2023 TO 31 MARCH

Approved Development & Complying Development Applications by Dubbo Regional Council and Private Certifiers-Period 1/03/2023 - 31/03/2023

Development Type	Number of Applications	Est. \$	New Developments	Est. \$	Additions and Alterations	Est. \$	New Dwellings	New Lots
Carport or garage	1	21,341	1	21,341				
Totals for Development Types	83	18,013,340				-	-	

Total Number of Applications for this period: 75

20

*** Note: There may be more than one Development Type per Development Application Statistics include applications by Private Certifiers

----- End of Report ------

F:\Authority\crystal\Applications\Approved Statistics LGA V1.0.rpt

APPENDIX NO: 3 - APPROVED APPLICATIONS - 1 MARCH 2022 TO 31 MARCH 2022



ITEM NO: IPEC23/10

ivic Administration Building ۲ P.O. Box 81 Dubbo NSW 2830 T (02) 6801 4000 F (02) 6801 4259 ABN 53 539 070 928

Print Date: 3/04/2023 Print Time: 2:39:22PM

Approved by Dubbo Region		il and Private (
Development Type	Number of Applications	Est. \$	New Developments	Est. \$	Additions and Alterations	Est. \$	New Dwellings	New Lots
Tourism Development	1	230,000			1	230,000		
Alterations and additions to commercial	3	1,890,000			3	1,890,000		
Alterations and additions to industrial	1	129,558			1	129,558		
Alterations and additions to residential	6	912,740			6	912,740		
Balconies, decks patios terraces or ve	1	13,621	1	13,621				
Dual occupancy	2	1,074,000	2	1,074,000			4	
Dwelling	24	10,294,578	24	10,294,578			24	
Earthworks / change in levels	1	34,320	1	34,320				
Garages carports and car parking spaces	6	220,807	6	220,807				
Industrial development	1	2,942,830	1	2,942,830				
Other	1	150,000	1	150,000				
Pools / decks / fencing	17	727,635	17	727,635				
Pub	1	46,750	1	46,750				
Recreational uses	1	3,911,000	1	3,911,000				
Secondary dwelling	4	266,400	4	266,400			4	
Shed	6	282,000	6	282,000				
Signage	2	30,000	2	30,000				
Subdivision of land	5	1,620,000	4	1,525,000				205
Retail Premises	1	30,000	1	30,000				
Demolition	1	2,000	1	2,000				

proved Development & Complying Development Application

F:\Authority\crystal\Applications\Approved Statistics LGA V1.0.rpt

Page 1

APPENDIX NO: 3 - APPROVED APPLICATIONS - 1 MARCH 2022 TO 31 MARCH

Approved Development & Complying Development Applications by Dubbo Regional Council and Private Certifiers-Period 1/03/2022 - 31/03/2022

Development Type	Number of Applications	Est. \$	New Developments	Est. \$	Additions and Alterations	Est. S	New Dwellings	New Lots
Totals for Development Types	85	24,808,239						

Total Number of Applications for this period: 71

20

*** Note: There may be more than one Development Type per Development Application Statistics include applications by Private Certifiers

----- End of Report ------

F:\Authority\crystal\Applications\Approved Statistics LGA V1.0.rpt

INFRASTRUCTURE, PLANNING AND ENVIRONMENT COMMITTEE Page 13

APPENDIX NO: 4 - APPROVED APPLICATIONS - 1 JULY 2022 TO 31 MARCH 2023



Civic Administration Building P.O. Box 81 Dubbo NSW 2830 T (02) 6801 4000 F (02) 6801 4259 ABN 53 539 070 928

ITEM NO: IPEC23/10

Print Date: 3/04/2023 Print Time: 3:11:11PM

Development Type	Number of Applications	Est. \$	New Developments	Est. \$	Additions and Alterations	Est. \$	New Dwellings	New Lots
Retail Building	2	958,000			2	958,000		
Subdivision - Residential	1	1,000,000						39
Alterations and additions to commercial	20	20,314,228			20	20,314,228		
Alterations and additions to industrial	3	908,000			3	908,000		
Alterations and additions to residential	44	8,786,707	2	615,000	42	8,171,707		
Balconies, decks patios terraces or ve	33	805,076	33	805,076				
Centre based childcare	3	6,727,991	3	6,727,991				
Demolition	11	1,073,702	9	1,018,702	2	55,000		
Dual occupancy	24	13,002,647	24	13,002,647			45	
Dwelling	192	87,480,989	191	87,195,453	1	285,536	191	2
Earthworks / change in levels	8	274,560	8	274,560				
Educational establishment	7	10,849,903			7	10,849,903		
Emergency services facility and bush fir	1	165,000	1	165,000				
Farm buildings	2	216,500	2	216,500				
Garages carports and car parking spaces	23	564,412	22	545,412	1	19,000		
Group homes	1	868,500	1	868,500			2	
Health services facilities	3	855,461	3	855,461				2
Industrial development	11	10,905,050	11	10,905,050				
Mixed use development	1	390,000	1	390,000				
Multi-dwelling housing	3	20,627,000	3	20,627,000			80	:
Other	5	11,019,024	5	11,019,024				
Pools / decks / fencing	90	4,046,573	90	4,046,573				

F:\Authority\crystal\Applications\Approved Statistics LGA V1.0.rpt

Page 1

APPENDIX NO: 4 - APPROVED APPLICATIONS - 1 JULY 2022 TO 31 MARCH 2023

Approved Development & Complying Development Applications by Dubbo Regional Council and Private Certifiers-Period 1/07/2022 - 31/03/2023

Development Type	Number of Applications	Est. \$	New Developments	Est. \$	Additions and Alterations	Est. \$	New Dwellings	New Lots
Pub	1	60,000	1	60,000				
Recreational uses	3	27,882,657	3	27,882,657				
Retaining walls, protection of trees"	3	12,320	3	12,320				
Secondary dwelling	19	4,360,826	19	4,360,826			19	
Shed	87	3,587,661	87	3,587,661				
Shop top housing	2	2,590,400	2	2,590,400			3	2
Signage	8	674,250	8	674,250				
Stratum / community title subdivision	4	5,000						8
Subdivision of land	45	7,155,000	11	3,658,000				80
Take-away food and drink premises	4	3,657,645	4	3,657,645				
Telecommunications and communication fac	3	3,023,554	3	3,023,554				
Business Premises	2	650,000	1	500,000	1	150,000		
Office Premises	1	7,150,000	1	7,150,000				
Retail Premises	5	1,650,311	3	1,005,000	2	645,311		
Change of Use	4	6,001	2	6,000	2	1		
Artisanal Food and Drink	2	40,500	1	8,000	1	32,500		
Dwelling alteration or addition	1	79,219			1	79,219		
Carport or garage	2	47,341	2	47,341				
Totals for Development Types	684	264,472,008	•				-	

Total Number of Applications for this period: 614

*** Note: There may be more than one Development Type per Development Application Statistics include applications by Private Certifiers

----- End of Report ------

F:\Authority\crystal\Applications\Approved Statistics LGA V1.0.rpt

APPENDIX NO: 5 - APPROVED APPLICATIONS - 1 JULY 2021 TO 31 MARCH 2022



Civic Administration Building P.O. Box 81 Dubbo NSW 2830 T (02) 6801 4000 F (02) 6801 4259 ABN 53 539 070 928

ITEM NO: IPEC23/10

Print Date: 3/04/2023 Print Time: 2:40:09PM

Approved by Dubbo Region:		oment & Comp cil and Private (
Development Type	Number of Applications	Est. \$	New Developments	Est. \$	Additions and Alterations	Est. \$	New Dwellings	New Lots
Dwelling - single	20	5,224,595	13	4,177,193	7	1,047,402	13	
Dwelling- Transportable/Relocatable	2	615,398	2	615,398			2	
Dwelling - Secondary/Dual Occ Dwelling	4	725,127	4	725,127			4	
Dwelling - Dual Occupancy, one storey	6	2,706,000	6	2,706,000			12	
Medium Density Res - one/two storeys	2	12,502,410	2	12,502,410			57	
Garage/Carport/Roofed Outbuildings	12	248,792	12	248,792				
Fences/Unroofed Structures	1	13,000	1	13,000				
Swimming Pool	4	127,500	4	127,500				
Office Building	3	511,000	2	498,000	1	13,000		
Retail Building	1	348,700			1	348,700		
Retail & Residential Building	1	28,000,000	1	28,000,000				
Factory/Production Building	1	1,000,000	1	1,000,000				
Warehouse/storage	4	1,378,800	4	1,378,800				
Health Care Facility - Other	2	710,000	1	710,000	1			
Educational Building	2	32,573,529	2	32,573,529				
Entertainment/Recreational Building	1	60,000			1	60,000		
Signs/Advertising Structure	1	12,000	1	12,000				
Home Business	1	2,000			1	2,000		
Change of Use - Commercial	3	23,000			2	3,000		13
Tourism Development	2	3,830,000	1	3,600,000	1	230,000		
Subdivision - Residential	11	2,577,000						37
Subdivision - Industrial	1	60,000						3

F:\Authority\crystal\Applications\Approved Statistics LGA V1.0.rpt

Page 1

APPENDIX NO: 5 - APPROVED APPLICATIONS - 1 JULY 2021 TO 31 MARCH 2022

Approved Development & Complying Development Applications by Dubbo Regional Council and Private Certifiers-Period 1/07/2021 - 31/03/2022

Development Type	Number of Applications	Est. \$	New Developments	Est. \$	Additions and Alterations	Est. \$	New Dwellings	New Lots
Subdivision - Rural	3	21,500	1	5,000				2
Alterations and additions to commercial	16	5,651,023			16	5,651,023		
Alterations and additions to industrial	2	2,529,558			2	2,529,558		
Alterations and additions to residential	36	4,857,274			36	4,857,274		
Balconies, decks patios terraces or ve	22	386,089	22	386,089				
Boarding house	2	1,616,015	2	1,616,015			3	
Demolition	15	366,000	15	366,000				
Dual occupancy	20	10,385,091	20	10,385,091			37	4
Dwelling	169	62,795,203	169	62,795,203			169	
Earthworks / change in levels	2	84,320	2	84,320				
Educational establishment	2	30,000	1	30,000	1			
Farm buildings	1	45,000	1	45,000				
Garages carports and car parking spaces	24	562,031	24	562,031			1	
Group homes	2	2,400,000	2	2,400,000			2	
Health services facilities	1	340,000	1	340,000				
Home business	2	5,500	2	5,500				
Industrial development	15	13,929,330	14	13,829,330	1	100,000		
Multi-dwelling housing	2	2,080,000	2	2,080,000			11	
Other	10	8,839,398	10	8,839,398				
Pools / decks / fencing	85	3,230,955	85	3,230,955			1	
Pub	1	46,750	1	46,750				
Recreational uses	2	4,611,000	2	4,611,000				
Restaurant or cafe	1	109,000			1	109,000		
Secondary dwelling	21	2,791,065	21	2,791,065			21	
Shed	64	1,770,071	64	1,770,071			1	
Signage	14	665,705	14	665,705				
Subdivision of land	26	2,147,000	18	1,975,000				236
Take-away food and drink premises	3	429,700			3	429,700		

F:\Authority\crystal\Applications\Approved Statistics LGA V1.0.rpt

Page 2

APPENDIX NO: 5 - APPROVED APPLICATIONS - 1 JULY 2021 TO 31 MARCH 2022

Approved Development & Complying Development Applications by Dubbo Regional Council and Private Certifiers-Period 1/07/2021 - 31/03/2022

Development Type	Number of Applications	Est. \$	New Developments	Est. \$	Additions and Alterations	Est. \$	New Dwellings	New Lots
Telecommunications and communication fac	1	300,000	1	300,000				
Business Premises	1	250,000	1	250,000				
Retail Premises	7	509,500	5	285,500	2	224,000		
Change of Use	8	303,000	6	48,000	2	255,000		
Artisanal Food and Drink	1	22,500	1	22,500				
Carport or garage	3	42,571	3	42,571				
Demolition	1	2,000	1	2,000				
Totals for Development Types	670	227,403,000						

Total Number of Applications for this period: 594

*** Note: There may be more than one Development Type per Development Application Statistics include applications by Private Certifiers

----- End of Report -----

F:\Authority\crystal\Applications\Approved Statistics LGA V1.0.rpt



REPORT: Draft Development Control Plan - Bindari Estate

DIVISION: REPORT DATE: TRIM REFERENCE: Development and Environment 29 March 2023 ID23/659

EXECUTIVE SUMMARY

Purpose	Seek endorsement	Fulfil legislated requirement
Issue	 was received detailed plan Lot 103 DP located with provisions of 2022. The draft D residential su The draft DO for a minin 	-initiated draft Development Control Plan (DCP) d from Compass Consulting Surveyors to provide nning and design guidance for development at 1286114 Hennessy Drive, Dubbo. This site is in the South-East Urban Release Area under the f the Dubbo Regional Local Environmental Plan OCP contains a range of controls to manage ubdivision and development. CP is required to be placed on public exhibition mum of 28 days, with consultation to be with the community.
Reasoning	 Clause 6.3 of be prepared 	tal Planning and Assessment Act, 1979. f the Dubbo Regional LEP 2022 requires a DCP to before development consent can be granted on ban Release Area.
Financial	Budget Area	Growth Planning.
Implications	Funding Source	Application fees.
	Proposed Cost	Council received \$10,500 upon lodgement as part of the required fees.
	Ongoing Costs	Nil.
Policy Implications	Policy Title	Dubbo Development Control Plan 2013.
	Impact on Policy	Upon adoption the draft DCP will provide development guidance for the subject land.

STRATEGIC DIRECTION

The Towards 2040 Community Strategic Plan is a vision for the development of the region out to the year 2040. The Plan includes six principle themes and a number of objectives and strategies. This report is aligned to:

Theme:	1 Housing	
CSP Objective:	1.1 Housing meets the current and future needs of our community	
Delivery Program Strategy:	1.1.1 A variety of housing types and densities are located close to appropriate services and facilities	

CSP Objective:

1.2 An adequate supply of land is located close to community services and facilities.

RECOMMENDATION

- **1.** That Council adopt the draft Bindari Estate Development Control Plan (attached in Appendix 1) for the purpose of public exhibition only.
- 2. That the draft Bindari Estate Development Control Plan be placed on public exhibition for a period of not less than 28 days in accordance with the requirements of the Environmental Planning and Assessment Act, 1979.
- 3. That Council undertake consultation with the Dubbo Aboriginal Community Working Party, traditional owners and other stakeholders in respect of the proposed Estate name "Bindari."
- 4. That following completion of the public exhibition period, a further report be presented to Council for consideration, including the results of public exhibition.

Stephen Wallace Director Development and Environment CC Growth Planner

BACKGROUND

1. What is a Development Control Plan?

A Development Control Plan (DCP) provides detailed planning and design guidance to support the aims, objectives and planning controls in the Dubbo Regional Local Environmental Plan (LEP) 2022.

A DCP guides developers, landowners, Council and the community on how land may be developed and change over time. A DCP includes a range of planning principles, objectives, performance measures and acceptable solutions to ensure the region is developed in a logical manner, with an emphasis on overall liveability, quality and sustainability.

2. Why is a Development Control Plan required?

The Dubbo Regional Local Environmental Plan (LEP) 2022 identifies a number of urban release areas in Dubbo. The site is located in the South East Urban Release Area.

Clause 6.3 of the Dubbo Regional LEP 2022 requires a site specific DCP to be prepared and considered by Council prior to Council considering a development application for residential subdivision of the land.

REPORT

1. Details of the Development Control Plan

A proponent-initiated draft DCP has been lodged with Council to provide detailed planning and design guidance for the future development of Lot 103 DP1286114 Hennessy Drive, Dubbo. The draft DCP applies to land within **Figure 1** below.



Figure 1 – Land to which the draft DCP applies

INFRASTRUCTURE, PLANNING AND ENVIRONMENT COMMITTEE Page 21

IPEC23/11

A DCP does not exist for land to the east of the site that is also within the urban release area. The draft DCP includes design guidance to ensure connectivity is available between these sites so as not to impact the overall efficiency, safety and function of Hennessy Drive. The guidance is identified in **Figure 2** below.



Figure 2 – Internal and external connectivity for the site

The following provides a brief summary of the various components of the draft DCP:

(a) Part 1 – Introduction

This section provides a number of administrative components required by the Environmental Planning and Assessment Act 1979.

- (b) Part 2 Residential Development and Subdivision
- (i) Residential Subdivision Controls

This section guides and provides specific requirements to assist in the undertaking of residential subdivision, and seeks to ensure it takes into account required planning and infrastructure provisions. It includes the following elements:

Element 1	Neighbourhood Design
Element 2	Lot Layout
Element 3	Street Design and Road Hierarchy
Element 4	Infrastructure
Element 5	Stormwater Management
Element 6	Water Quality Management
Element 7	Environmental Management
	Church Turner

(ii) Residential Design Controls

This section guides and provides specific requirements to assist in the planning, design and undertaking of residential development, and ensure it is responsive to site and the surrounding neighbourhood. It includes the following elements:

Element 1	Architectural Design and Streetscape
Element 2	Building Envelopes
Element 3	Solar Access
Element 4	Private Open Space
Element 5	Fencing
Element 6	Infrastructure
Element 7	Visual and Acoustic Privacy
Element 8	Vehicular Access and Car Parking
Element 9	Waste Management
Element 10	Detached Development (Outbuildings, Sheds, Garages)
Element 11	Environmental Management

(iii) Residential Landscaping Controls

This section is designed to ensure landscaping can be strategically developed and maintained to optimise the standard of the estate's presentation, and increase their attractiveness to both potential residents and visitors.

2. Consultation and Next Steps

Whilst not being a planning issue for the consideration of Council as part of the Development Control Plan, the Proponent has chosen the name Bindari for the Estate, which is understood to mean 'high place' in the Wiradjuri language. As part of Council's consultation processes for the draft Development Control Plan, consultation will be undertaken with the Dubbo Aboriginal Community Working Party as to the proposed Estate name.

Suitable recommendations have been included in the report in respect of consultation around the proposed name of the Estate.

Following Council's consideration, the draft DCP will be placed on public exhibition for a minimum of 28 days in accordance with the provisions of the Environmental Planning and Assessment Act 1979.

A notice will be placed on Council's website and in the Dubbo Customer Experience Centre, and in the Daily Liberal newspaper. Adjoining land owners will be notified by letter.

Following completion of the public exhibition period, a further report will be provided to Council for consideration

3. Resourcing Implications

Council received \$10,500 upon lodgement as part of the required fees.

INFRASTRUCTURE, PLANNING AND ENVIRONMENT COMMITTEE 13 APRIL 2023

IPEC23/11

Total Financial Implications	Current year (\$)	Current year + 1 (\$)	Current year + 2 (\$)	Current year + 3 (\$)	Current year + 4 (\$)	Ongoing (\$)
a. Operating revenue	10,500	0	0	0	0	0
b. Operating expenses	10,500	0	0	0	0	0
c. Operating budget impact (a – b)	0	0	0	0	0	0
d. Capital Expenditure	0	0	0	0	0	0
e. Total net impact (c – d)	0	0	0	0	0	0

Does the proposal require ongoing funding? No

Table 1. Ongoing Financial Implications

4. Timeframe

Key Date	Outcome	
13 April 2023	13 April 2023 Infrastructure, Planning and Environment Committee consideration	
27 April 2023 Council consideration		
May 2023 Public exhibition period		
June 2023	Consideration of submissions	
July 2023 Council consideration		

APPENDICES:

1. Draft Development Control Plan - Bindari Estate

ITEM NO: IPEC23/11



Draft Bindari Estate Development Control Plan

Lot 103 DP1286114

TABLE OF CONTENTS

Part 1	Intro	duction		. 3
	1.1.		is Plan	-
	1.2.	Land to which this Plan applies		
	1.3.	Purpose of	this Plan	. 3
	1.4.	Statutory C	ontext	.4
	1.5.	Adoption a	nd Commencement	.4
	1.6.	Relationshi	p to other Plans and Documents	.4
	1.7.		p to the Dubbo Development Control Plan 2013	
Part 2			lopment and Subdivision	
	2.1.		Subdivision Controls	
		Element 1.	Neighbourhood Design	
		Element 2.	Lot Layout	. 8
		Element 3.	Street Design and Road Hierarchy	10
		Element 4.	Infrastructure	13
		Element 5.	Stormwater Management	14
		Element 6.	Water Quality Management	16
		Element 7.	Environmental Management	17
		Element 8.	Street Trees	19
	2.2.	Residential	Design Controls	21
		Element 1.	Architectural Design and Streetscape	22
		Element 2.	Building Envelopes	24
		Element 3.	Solar Access	25
		Element 4.	Private Open Space	26
		Element 5.	Fencing	27
		Element 6.	Infrastructure	29
		Element 7.	Visual and Acoustic Privacy	30
		Element 8.	Vehicular Access and Car Parking	32
		Element 9.	Waste Management	33
		Element 10.	Detached Development (Outbuildings, Sheds and Garages)	34
		Element 11.	Environmental Management	35
	2.3.	Landscapin	g Controls	36

Draft Development Control Plan – Bindari Estate

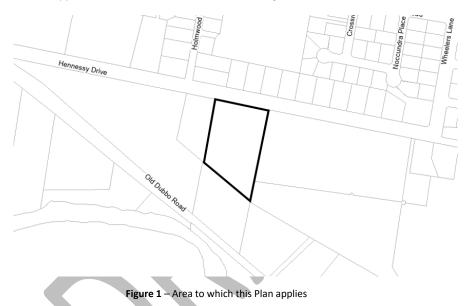
Part 1 Introduction

1.1. Name of this Plan

This Development Control Plan (DCP) is known as Bindari Estate Development Control Plan (the Plan).

1.2. Land to which this Plan applies

This Plan applies to Lot 103 DP1286114, identified in Figure 1 below.



1.3. Purpose of this Plan

The purpose of this Plan is to provide detailed planning and design guidelines for land within the South-East Urban Release Area, in line with Part 6 of the Dubbo Regional Local Environmental Plan 2022.

The purpose of this Plan is to:

- Provide guidance to developers/applicants/builders in the design of development to which this Plan applies;
- Communicate the planning, design and environmental objectives and controls against which the consent authority will assess development applications;
- Provide guidance on the orderly, efficient and environmentally sensitive development of the Bindari Estate;
- Create an attractive neighbourhood by encouraging high quality urban design outcomes and protecting environmental assets;
- Promote quality urban design outcomes within the context of environmental, social and

Draft Development Control Plan – Bindari Estate

economic sustainability; and

Enhance both existing and future traffic connectivity and parking provision along Hennessy Drive

1.4. Statutory Context

This Plan has been prepared by Council in accordance with Section 3.43 of the Environmental Planning and Assessment Act, 1979 (the Act), Part 2 of the Environmental Planning and Assessment Regulation 2021 (the Regulation), and Clause 6.3 of the Dubbo Regional Local Environmental Plan 2022 (LEP).

1.5. Adoption and Commencement

This Plan was adopted by Council at the meeting on xx/xx/xxx and commenced on xx/xx/xx.

1.6. Relationship to other Plans and Documents

Under the Act, Council is required to take into consideration the relevant provisions of any Environmental Planning Instrument (EPI) and this Plan when determining a development application on land to which this Plan applies. Compliance with any EPI or this Plan does not infer development consent will be granted.

The provisions of this Plan must be read in conjunction with any relevant EPI. In the event of any inconsistency between an EPI and this Plan, the provisions of the EPI prevail.

1.7. Relationship to the Dubbo Development Control Plan 2013

The provisions of this Plan should be read in conjunction with other relevant provisions of the Dubbo Development Control Plan 2013. In the event of any inconsistency between this Plan and the Dubbo DCP 2013, the provisions of this Plan prevail.

Draft Development Control Plan – Bindari Estate

Part 2 Residential Development and Subdivision

2.1. Residential Subdivision Controls

This section is designed to encourage 'best practice' solutions for the design of residential subdivisions. The achievement of pleasant, safe and functional subdivision is the main objective for any subdivision on the land.

The objectives of this section are:

- Subdivision facilitates the achievement of a pleasant, safe and functional neighbourhood;
- A mix of dwelling sizes are facilitated and complement the character of the area; and
- Low density residential accommodation is facilitated with economic use of infrastructure.

This section lists subdivision design elements under the following headings:

Neighbourhood Design
Lot Layout
Street Design and Road Hierarchy
Infrastructure
Stormwater Management
Water Quality Management
Environmental Management
Street Trees

Draft Development Control Plan – Bindari Estate

Element 1. Neighbourhood Design

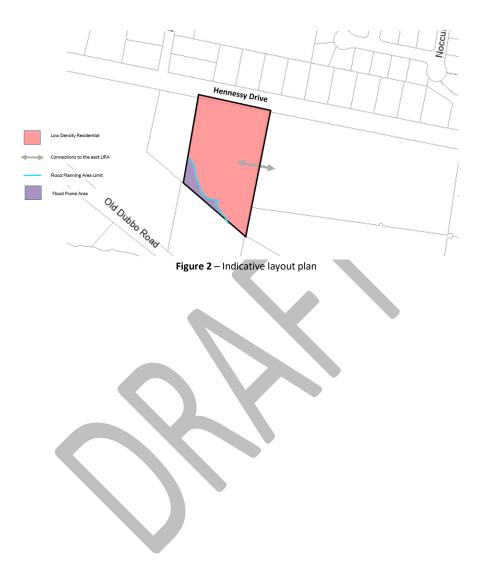
Objectives

- The neighbourhood offers opportunities for social interaction;
- The neighbourhood has a coherent streetscape with a distinctive low density character;
- The neighbourhood design provides for the efficient movement of vehicles, pedestrians and cyclists; and
- Existing and future site constraints are considered early in the design process.

-	ormance criteria objectives may be achieved where:	Acceptable solutions The acceptable solutions illustrate one way of meeting the associated performance criteria:			
P1	The neighbourhood provides good internal and external connections for vehicle, pedestrian and cycle movements.				
P2	The neighbourhood maintains existing topography, drainage, stability and amenity of the site and adjoining sites.				
Р3	Neighbourhood design provides passive surveillance of residences and public areas to enhance personal safety and minimise the potential for crime.	,			

Draft Development Control Plan – Bindari Estate

ITEM NO: IPEC23/11



Draft Development Control Plan – Bindari Estate

Element 2. Lot Layout

Objectives

- Lot sizes provide opportunities for a range of residential design and dwelling sizes;
- Attractive residential streets are created that improve the presentation of dwellings; and
- Subdivisions have direct access to a public road, rather than battle-axe lots, in order to maintain the residential amenity and character of the locality.

		The a	ptable solutions acceptable solutions illustrate one way of meeting ssociated performance criteria:
Ρ1	A range of lot types with varying areas, frontages and depths are provided to enable a mix of housing types and sizes.	A1.2 A1.3 A1.4	Development complies with the minimum lot size requirements of the Dubbo Regional LEP 2022. Lots are regular in shape. Irregular shaped lots are only provided where topography and site hazards result in regular lots not being able to be achieved. Where lots are irregular in shape, they are of a sufficient size and shape to accommodate development in accordance with this Plan. Lots are oriented in an east-west direction to maximise solar access. Exceptions to this orientation may be considered where topography, drainage lines or other natural hazards prevent achievement.
Lot fr P2	rontage Lots are a suitable configuration to reduce garage dominance in residential streets.	A2.1	The design of lots provides vehicular access to the rear or side of lots where front access is restricted or not possible.
Battl P3	e-axe lots Battle-axe lots are avoided, but where provided, do not compromise the amenity of the streetscape, public domain and neighbouring lots.	A3.2	Battle-axe lots are only provided where topography and site hazards result in regular lots not being able to be achieved. Where provided, battle-axe lots are not located in a consecutive arrangement. Where provided, battle-axe lots have an area larger than 4000m ² , excluding the access handle.

Draft Development Control Plan – Bindari Estate

Performance criteria The objectives may be achieved where:	Acceptable solutions The acceptable solutions illustrate one way of meeting the associated performance criteria:
	 A3.4 Where provided, a battle-axe handle must: be at least 7 metres wide; not service more than one lot; have a maximum length of 60 metres; incorporate a landscaping strip with a minimum width of 1 metre; allow vehicles to enter and exit in a forward direction; and Not have reciprocal rights of way imposed on a S88B Instrument.
Cul-de-sacs P4 The subdivision layout shall minimise the use of cul-de-sacs.	 A4.1 Cul-de-sacs are minimised. Where provided, the maximum number of dwellings served by the head of a cul-de-sac is three; A4.2 Sufficient area is provided at the head of cul-de-sacs for waste disposal vehicles to make a three-point turn.
Corner lots P5 Corner lots are of sufficient dimensions and size to enable residential controls to be met.	A5.1 Corner lots are designed to allow residential accommodation to positively address both street frontages.
Waste collection P6 The lot layout does not compromise waste collection services.	 A6.1 Each lot must identify a waste collection area that is suitable for the presentation of three bins to be collected. A6.2 Waste collection areas must not obstruct other major traffic or property use including garage access.

Draft Development Control Plan – Bindari Estate

Element 3. Street Design and Road Hierarchy

Objectives

- Streets fulfil their designated function within the estate;
- A safe and convenient street environment is created for pedestrians and cyclists;
- The street network provides flexibility for future connections to adjoining sites;
- The efficiency, safety and function of Hennessy Drive is not impacted by vehicles entering and exiting the estate;
- The efficiency, safety and function of the street network is not impacted by on-street parking; and
- The street network accommodates public service utilities and drainage systems.

		Acceptable solutions The acceptable solutions illustrate one way of meeting the associated performance criteria:
Henn P1	and location of lots does not	A1.1 Access to lots from Hennessy Drive is prohibited.A1.2 Only one access is provided from Hennessy Drive into the estate.
Funct P2	tion and width The subdivision layout takes into traffic generations to serve the future allotments to the east of the subject site.	
Ρ3	 The street network is sufficient to cater for all street functions, including: Safe and efficient movement of all users; Provision for emergency and service vehicles; Provision for parked vehicles; Provision for landscaping; Location, construction and maintenance of public utilities; and Stormwater conveyance. 	

Draft Development Control Plan – Bindari Estate

Performance criteria The objectives may be achieved where:		Acceptable solutions The acceptable solutions illustrate one way of meeting the associated performance criteria:			
P4	The street ne all pedestria encourages environment	incorpo	cyclists and beed traffic	A4.2 A4.3 A4.4	 Adequate pavement markings; Well-lit lighting; Stable surface; Safe sight distances; Warning signs; and Safety rails (where appropriate for cyclists). The internal road system is sealed to provide for two way traffic under all weather conditions.
					Roll top kerb and guttering is provided for the road design. Stormwater inlets are located away from corners to ensure continuous access at critical points.
_					•
Footp P6	path Footpaths ar for all users.	re pedestr	rian-friendly		Local streets on which there is access to lots are provided with a path on one side of the carriageway pavement.
				A6.2	Pedestrian footpaths are 1.5 metres wide and constructed of concrete or paving blocks for the full width, and are located central to the kerb and lot boundary.

Draft Development Control Plan – Bindari Estate

Performance criteria	Acceptable solutions The acceptable solutions illustrate one way of meeting	
where:	the associated performance criteria:	
	 A6.3 Footpaths take into consideration: The need to encourage walking; Pedestrian safety for the all users; The ease of use via cycling networks; Lighting complies with AS/NZ 1158.1 and the Dark Sky Planning Guideline 2016; and Street trees and their root systems. 	
P7 The street network is sufficient to cater for waste collection vehicles.	A7.1 The street network reduces the need for reversing of waste collection vehicles. This includes cul-de-sacs and temporary turning heads as a result of staging and construction works.	
	A7.2 The road width accommodates Council's waste vehicles without impacting other road users, including the side loading vehicle and lift arm movement/rotation.	
	A7.3 Sufficient area is provided at the head of cul-de-sacs for waste disposal vehicles to manoeuvre even when cars are parked in the street.	
	 A7.4 Each lot has a sufficient waste collection area at the front that: is suitable for the storage of three bins to be collected that doesn't obstruct traffic flows, vehicle entry to the property or pedestrian movements; is not located near street trees. 	

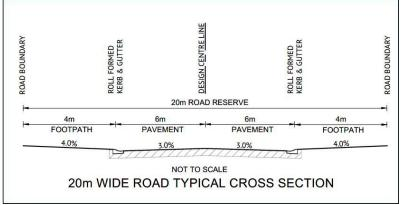


Figure 3: Cross-section of the 20 metre road reserve

Draft Development Control Plan – Bindari Estate

Element 4. Infrastructure

Objectives

- Infrastructure has the capacity and can be economically extended in a timely manner to accommodate new development;
- Development is provided with appropriate physical services; and
- Reduce the conflict between infrastructure utilities and driveways or street lights.

The objectives may be achieved		Acceptable solutions The acceptable solutions illustrate one way of meeting the associated performance criteria:		
	e: The design and provision of infrastructure is cost-effective over their lifecycle and incorporate provisions to minimise adverse	the associated performance criteria: A1.1 Utility services are designed and provided in accordance with the requirements of the relevant service authorities.		
		lighting is provided in accordance with AS/NZS 1158.1.1.		
P2	Compatible public utility services are located in common trenching in order to minimise the land required and the costs for underground services.	Council's Policy.		

Draft Development Control Plan – Bindari Estate

Element 5. Stormwater Management

Objectives

- Stormwater drainage systems are provided in accordance with the requirements of Council;
- Stormwater systems adequately protect people, the natural and built environments;
- Stormwater systems are provided in a cost effective manner in terms of initial costs, longevity and maintenance; and
- Stormwater contributes positively to environmental enhancement of catchment areas especially in flood-affected areas.

The objectives may be achieved		Acceptable solutions The acceptable solutions illustrate one way of meeting the associated performance criteria:		
P1	Stormwater infrastructure has the capacity to safely convey stormwater flows without causing nuisance or substantial damage to the site, upstream and downstream properties.		 system is in accordance with Council standards, including: Australian Rainfall and Runoff, 1987 and 2019 versions; AUS-SPEC #1 NSW 1999 Development Specification Series – Design and Construction; AUSTROAD Guideline, Guide to Road Design Part 5A: Drainage – Road Surface, Networks, Basins and Subsurface. 	
Ρ2	Stormwater design and management includes the upstream flows as part of the development.		 The stormwater system is designed for: Minor (piped) systems to cater for the 10% Annual Exceedance Probability (AEP); and Major, (overland) systems are to cater for the 1% AEP storm events. Stormwater design and management addresses the upstream flows (including but not limited to Hennessy Drive) and shall include the existing catchments and the effects of proposed and likely future development of the site and the catchment area. 	
Drain P3	•		Lots are graded to discharge stormwater to the public road.	

Draft Development Control Plan – Bindari Estate

Performance criteria The objectives may be achieved where:	Acceptable solutions The acceptable solutions illustrate one way of meeting the associated performance criteria:		
drainage.	A3.2 Interallotment drainage and associated easement provided where any part of any lot, roof water or su water does not drain to a public road without trave one or more adjacent downhill lots.	urface	
	A3.3 Each lot requiring interallotment drainage has a su inlet pit located in the lowest corner or portion or allotment. Lots are graded to the interallotment pit.	of the	
	A3.4 Interallotment drainage lines are located approxima metre from property boundaries within a 2 m easement created for this purpose and reflected of subdivision plan and 88B instrument.	, metre	
	A3.5 The design of the inter-allotment drainage system accordance with Australian Rainfall and Runoff: A Gu Flood Estimation, Commonwealth of Aus (Geoscience Australia), 2019.		

Element 6. Water Quality Management

Objective

• Stormwater discharge to surface and underground receiving waters, during construction and in developing catchments, does not degrade the quality of water in the receiving areas.

Performance criteria The objectives may be achieved where:	Acceptable solutions The acceptable solutions illustrate one way of meeting the associated performance criteria:
P1 System design optimises the interception, retention and removal of water-borne pollutants prior to their discharge to receiving waters.	with any application for subdivision. It must be

Draft Development Control Plan – Bindari Estate

Element 7. Environmental Management

Objectives

- Development prevents the loss of, and damage to, life, property and the environment due to contamination, bushfires and flooding; and
- Development is designed and sited to avoid environmental impacts.

Performance criteria		Acceptable solutions				
The objectives may be achieved		The a	The acceptable solutions illustrate one way of meeting			
wher	re:	the a	ssociated performance criteria:			
Conta P1	aminated land Potential site contamination issues are adequately identified and remediated.		Development complies with the State Environmental Planning Policy (Resilience and Hazards) 2021. All contamination investigations (stage 1 or 2),			
		A1.2	remediation (stage 3) and validation work (stage 4) must be undertaken at the subdivision development application stage. It must be undertaken by a suitably qualified consultant and in accordance with the protocols of NSW EPA Contaminated Sites Guideline Booklets or NEPM (2013 Amended) or the relevant.			
	fire hazard					
P2	Subdivision development on bushfire prone land protects life and does not increase the bushfire risk management and maintenance responsibilities.		Subdivision development on the land identified as bushfire prone complies with the bush fire protection measures in the NSW RFS's <i>Planning for Bush Fire</i> <i>Protection Guideline 2019</i> (or equivalent).			
Floor						
P3	-		Subdivision development does not increase the flood hazard (e.g. by way of increased depth, duration or velocity of flood waters or a reduction in warning times) for the site and surrounding area.			
		A3.2	The location of the 1% AEP and PMF flood lines must be verified by ground survey.			
		A3.3	Development in the flood planning area does not result in a reduction in flood storage capacity.			
		A3.4	 No excavation and/or filling occurs on land within the flood planning area, unless an assessment, undertaken by a suitably qualified consultant, demonstrates: it does not negatively impact the overall hydrology, hydraulics and flood capacity of the watercourse; it does not in any way result in the reduction of flood storage capacity on the site; and such earthworks result in the rehabilitation and repair of the hydrological network and the riparian ecology of the watercourse. 			

Draft Development Control Plan – Bindari Estate

The objectives may be achieved		Acceptable solutions The acceptable solutions illustrate one way of meeting the associated performance criteria:	
		A3.5	Fencing in the flood planning area does not cause an obstruction to the free flow of flood waters or have the ability to break and become debris.
Natural and cultural features			
P4	Natural and cultural features in the area are emphasised and enhanced in the design of the		Watercourses and natural vegetation are retained in the design of the subdivision.
	subdivision.		The subdivision pattern recognises the natural drainage patterns across the site so as to minimise the depth of earthworks.
		A4.3	Development considers and maximises the protection of existing natural features in the planning, development construction and operation phase.

~

Element 8. Street Trees

Objectives

- Street trees are planted to enhance the local environment and reduce the urban heat effect; and
- Natural features and vegetation are emphasized in the design of the subdivision.

Performance criteria		Acceptable solutions			
	objectives may be achieved	The acceptable solutions illustrate one way of meeting the associated performance criteria:			
P1	Development preserves significant trees and natural vegetation.	A1.1 A Landscape Plan and Planting schedule is included with any application for subdivision. It must be prepared by a suitability qualified person, and include the requirements shown in Table 1 .			
P2	enhance the local environment, provide an attractive and interesting	 A2.2 Landscaping within the road reserve includes appropriate detailed designs that address: access and manoeuvrability of heavy vehicles, street sweepers and vehicles; the impact of the root system on the carriage way; ongoing maintenance of the tree and carriageway; relationships with future driveway locations; and impacts on and location of underground infrastructure. A2.3 Street trees are located to provide appropriate shade to pedestrian pathways. A2.4 Street trees must: be used consistently to distinguish public and private spaces; minimise risk to utilities and services and minimise ongoing water consumption; be durable and suited to the street environment and include endemic species; and complement and define the neighbourhood area, ecological linkages, street hierarchy, precinct entries, 			
Р3	Street trees are designed and located to not impact built infrastructure.	 significant intersections, and significant view lines. A3.1 The selection and placement of street trees takes into consideration: The location of infrastructure and easements; Pruning and shaping adaptability of selected trees; Driveways placements; Front setbacks; Lateral spread of branches; 			

Draft Development Control Plan – Bindari Estate

	 Road verge widths; Waste services collections; and Pedestrian and vehicle vision;
A3.2	 Street trees must not be planted: less than 5 metres from street lights and stormwater entry pits;
	 less than 1 metre from a concrete footpath or cycleway; and
	• Less than 10 metres from road corners or intersections.

Site Analysis Plan	Submission Requirements (It must include but not limited to)			
A site analysis plan should capture the unique environmental setting of the proposed project.	 a. Must be at an appropriate scale, show true north and 1 metre contours; b. Show surrounding buildings, roads, paths, cycleway, creek lines, existing trees and vegetation and land form, pedestrian, vehicular and maintenance access; c. Show existing and proposed services; d. Show any easements or other site encumbrances; e. Show overland flow path and natural site drainage; f. Show areas of protected vegetation; g. Show any applicable bushfire asset protection zones and other firefighting requirements; h. Show waste storage areas and access 			
Landscape Concept Plan	Submission Requirements (It must include but not limited to)			
A landscape concept plan must provide an illustrated plan showing all key site features and design elements.	 a. The plan should be at an appropriate scale and should include: Name business address and contact details of the person or business that prepared the plans; The address of the site including DP and Lot number; Job, plan number, revision and date; Site boundaries and surveyed dimensions; North point; Existing and proposed levels; Show site analysis detail (a) to (h); Indicative planting plan and plant schedule. 			

Table 1 – Landscape Plan requirements

Draft Development Control Plan – Bindari Estate

2.2. Residential Design Controls

This section is designed to encourage 'best practice' solutions and clearly explain requirements for the development of residential development.

This section lists design elements under the following headings:

Element 1	Architectural Design and Streetscape
Element 2	Building Envelopes
Element 3	Solar Access
Element 4	Private Open Space
Element 5	Fencing
Element 6	Infrastructure
Element 7	Visual and Acoustic Privacy
Element 8	Vehicular Access and Car Parking
Element 9	Waste Management
Element 10	Detached Development (Outbuildings, Sheds, Garages)
Element 11	Environmental Management

Draft Development Control Plan – Bindari Estate

Element 1. Architectural Design and Streetscape

Objectives

- Residential development is designed to create an attractive neighbourhood;
- Development creates visual interest through articulation and design features;
- An attractive streetscape is maintained along Hennessey Drive;
- The design and location of development responds to individual site constraints; and
- A mix of dwelling sizes are provided to encourage a diversity of built form design.

Performance criteria	Acceptable solutions	
The objectives may be achieved where:	The acceptable solutions illustrate one way of	
	meeting the associated performance criteria:	
	The acceptable solutions illustrate one way of meeting the associated performance criteria: A1.1 The primary frontage facade of development addresses the street and incorporates a visible	
	A1.5 Front facades feature at least one ground floor habitable room with a window facing the street.	
	A1.6 Walls longer than 10 metres are articulated with a variation of more than 600mm for a minimum length of 4 metres.	
	A1.7 Where development is located on a corner lot, it is designed to face each street frontage.	

Draft Development Control Plan – Bindari Estate

Performance criteria The objectives may be achieved where:		Acceptable solutions The acceptable solutions illustrate one way of meeting the associated performance criteria:	
P2	Garages and parking structures integrate with features of the dwelling and do not dominate the street frontage or views of the dwelling from the street.		The width of a garage door or parking structure facing the street is not greater than 30% of the total width of the front of the building.
Dual P3	occupancy development Dual occupancy development and densities are appropriate and compatible with the local context.	A3.2	The minimum lot frontage for a dual occupancy is 30 metres. A dual occupancy is not located on a battle-axe lot. Dual occupancy is not designed as 'mirror image'.
Heni P4	nessy Drive The streetscape character of Hennessy Drive is enhanced.	A4.1	Development with a boundary to Hennessy Drive incorporates elements to address both Hennessy Drive and the primary frontage. This includes appropriate design features, orientation and suitable fencing treatments.

Element 2. Building Envelopes

Objectives

- Appropriate and acceptable building setbacks are provided;
- The height of development is compatible with the character of the area and protects the amenity of neighbouring properties in terms of visual bulk, access to sunlight, privacy and views;
- Habitable rooms and private open space within the development and adjacent development receive adequate sunlight and ventilation;
- Development on corner lots provides an appropriate secondary street setback; and
- Garages and parking structures do not dominate the streetscape.

		Acceptable solutions The acceptable solutions illustrate one way of meeting the associated performance criteria:	
 Front, side and rear setbacks P1 Setbacks are provided to allow flexibility for the sitting of buildings, landscaping and fencing whilst reducing visual bulk of development along the streetscape. 		A1.2	metres from the front boundary. Garages, carports and parking structures are in line with or behind the alignment of the front façade of the dwelling.
	\sim	A1.3	Development is setback a minimum of 5 metres from the side boundary and 10 metres from the rear boundary.
Corne P2	er lots Development on corner lots addresses both street frontages.	A2.1	Development is setback a minimum of 8 metres from the secondary frontage.
Lots a P3	adjacent to Hennessy Drive Development minimises the visual bulk of when viewed from Hennessy Drive to maintain an attractive streetscape.	A3.1	Development is setback a minimum of 10 metres from Hennessy Drive.
Building height P4 Development is compatible with the height, bulk and scale of the desired future character of the locality.		A4.1	Development has a maximum height of 9 metres above existing ground level.
		A4.2	Development does not exceed two storeys.
Site o	coverage		
P5 The density, bulk and scale of development is appropriate for the site and provides an appropriate area for landscaping, outdoor activities and stormwater infiltration.		A5.1	Development has a maximum site coverage of 60%. This includes any outbuildings, but does not include pools and associated paving within the pool curtilage.
Setba P6	acks to landscaping Development is sufficiently setback to accommodate and preserve significant trees.	A6.1	Any development must not impact the integrity of street trees including the root system.

Draft Development Control Plan – Bindari Estate

Element 3. Solar Access

Objectives

- Development provides an acceptable level of solar access for occupants;
- Development does not significantly impact the solar access and amenity of adjoining and adjacent lots; and
- Habitable rooms and private open space of both the subject and adjacent development can receive adequate sunlight, ventilation and amenity.

	ormance criteria objectives may be achieved re:	The acc	ble solutions eptable solutions illustrate ciated performance criteria	,
Sola P1	r access Development is designed to ensure solar access is available to habitable rooms, solar collectors, private open space and clothes drying facilities.	A1.2 Or th m		tation, the setback on acreased to allow for
P2	Development does not reduce the level of solar access for adjoining or adjacent allotments.	ab 9 ; A2.2 Ac m	adow diagrams are submitted ove single storey. Shadow diag m, 12 pm and 3 pm on June 2 joining and adjacent deve nimum of four hours solar acc 9 am and 3 pm on 22 June for habitable rooms; and 75% of the principal private	grams are prepared for 2. elopment receives a ess between the hours :
	PRIVATE OPEN SPACE		NORTH southern bou sunlight to e in the dwellin	built close to the indary enables winter nter habitable rooms ng. Good solar access o private open space r.

Figure 4 - Required siting of dwellings on east-west lots

Draft Development Control Plan – Bindari Estate

Element 4. Private Open Space

Objectives

- Each lot has sufficient area for landscaping and deep soil planting areas;
- The quality of the built environment is enhanced through landscaping;
- Private outdoor open space is well-integrated with the development and is of sufficient area to meet the needs of occupants; and
- Ensure landscaping is maintained to minimise the risk of bushfires.

Performance criteria The objectives may be achieved where:		Acceptable solutions The acceptable solutions illustrate one way of meeting the associated performance criteria:	
Ρ1	Principle private open space is well- integrated in the development and is of sufficient area to meet the needs of occupants.	 A1.1 Residential development has principle propen space that: has a minimum area of 50% of the gross area of the development; and has a minimum dimension of 5 metres. Note: this area can include covered, but enclosed, outdoor entertainment areas. A1.2 All principle private open space is diaccessible from the main living area. 	floor t not
P1	Development incorporates an appropriate area for landscaping and private open space.	 A1.1 Development incorporates the folk landscaped area: A minimum of 40% of the site behind building line must be landscaped area; a A minimum of 40% of the area forward or building line must be landscaped area. Note: Landscaped area means a part of a site for growing plants, grasses and trees, but doe include any building, structure or hard paved A1.2 Areas less than 3 metres in width are not included in the calculation of landscaped area All private open space is located behind the building line and is screened to provide for privacy of occupants and the occupant adjoining properties. 	nd of the used es not area. to be a. front or the

Draft Development Control Plan – Bindari Estate

Element 5. Fencing

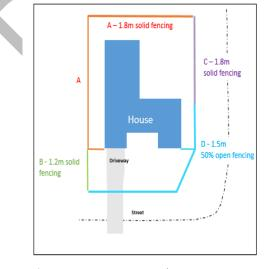
Objectives

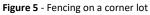
- Transparent and open style fencing is utilised and provided with suitable landscaping;
- Fencing is of a high quality and does not detract from the streetscape;
- Rear and side fencing assists in providing privacy to private open space areas; and
- Fence height, location and design does not affect traffic and pedestrian visibility at intersections.

-	ormance criteria objectives may be achieved where:	Acceptable solutions The acceptable solutions illustrate one way of meeting the associated performance criteria:
2008		with SEPP (Exempt and Complying Development Codes)
	ils of any fencing which does not meet t lopment application.	this criteria must be provided and assessed as part of a
P1	Fences are consistent with the character of the area, reflect the local streetscape and do not cause undue overshadowing of adjoining development.	 constructed with open wire, pickets, slats, timber palings or rails;
Front P2	t fences Front fences enable outlook from the development to the street to facilitate surveillance and safety.	 A2.1 Front fences have a maximum height of: 1.2 metres if solid or less than 20% transparent; or 1.5 metres if greater than 50% transparent.
Fence P3	es along Hennessey Drive Fences along Hennessy Drive are adequately detailed for visual interest and do not present as long and unbroken.	
Side P4	and rear fences Fencing style and materials reflect the local streetscape and do not cause undue overshadowing of adjoining development.	maximum height of 1.8 metres.

Draft Development Control Plan – Bindari Estate

The objectives may be achieved where:		Acceptable solutions The acceptable solutions illustrate one way of meeting the associated performance criteria:	
Corn P5	er lots Fences on secondary frontages do not dominate the streetscape.	 A5.1 Fences on the secondary frontage: have a maximum height of 1.8 metres for 50% of the length of the boundary to the secondary road, which is measured from the corner splay of the primary road boundary, and comply with Figure 5. A5.2 Fences on the secondary frontage are articulated and provided with vegetation screening to softer the visual impact of the fence. 	
P6	Fencing on corner lots do not impede motorists' visibility at the intersection.	A6.1 Fencing is either splayed, setback, reduced in height or transparent to maintain visibility for motorists. The extent of the splay will be determined by Council in consideration of the characteristics of the road and the radius of the kerb return.	
Fenc P7	ing of battle-axe lots Fences along battle-axe handles do not impact the amenity of both the lot and the neighbouring lots.	A7.1 Fencing on the shared boundary of a battle-axe handle has a maximum height of 1.5 metres.	
Gene P8	eral Fences do not interfere with the stormwater flows across the site.	There are no Acceptable Outcomes.	





Element 6. Infrastructure

Objectives

- Development takes advantage of existing infrastructure;
- Infrastructure has the capacity or can be economically extended to accommodate new development;
- Development is provided with appropriate infrastructure; and
- The impact of increased stormwater run-off to drainage systems is minimised.

	ormance criteria objectives may be achieved where:	Acceptable solutions The acceptable solutions illustrate one way of meeting the associated performance criteria:
Infra P1	Structure Provision Development does not overload the capacity of public infrastructure including reticulated services, streets, open space and human services.	 A1.1 Infrastructure is provided in accordance with: Council's adopted version of AUSPEC and relevant policies, and the requirements of the appropriate authority.
P2	Development is connected to reticulated sewerage, water supply, electricity, telecommunications and natural gas as appropriate.	 A2.1 Development is connected to: Council's reticulated water supply, sewerage and stormwater drainage system in accordance with Council's adopted version of AUSPEC and relevant policies; Electricity in accordance with the requirements of the appropriate authority; and Telecommunications system and the National Broadband Network Infrastructure in accordance with the requirements of the appropriate authority.
P3	Stormwater leaving the site does not exceed the capacity of the stormwater system.	 A3.1 Development incorporates minimal impervious areas and is limited to the capacity of Council's stormwater system. A3.2 Stormwater is not directed onto neighbouring lots. A3.3 Finished lot levels allow for a stormwater overland flow path through the lot.
P4	Development conforms to the natural land forms and site constraints without the need for excessive excavation and/or fill.	A4.1 Excavation and/or filling does not change the natural ground level of the site by more than 1 metre.

Draft Development Control Plan – Bindari Estate

Element 7. Visual and Acoustic Privacy

Objectives

- Development is designed to limit overlooking into the private open space of adjoining development;
- Noise does not impact the amenity of adjoining development; and
- The internal living and sleeping areas are protected from inappropriate levels of external noise.

Performance criteria	Acceptable solutions
The objectives may be achieved	The acceptable solutions illustrate one way of
where:	meeting the associated performance criteria:
Visual privacy P1 Private open space and living rooms of adjacent development are protected from direct overlooking.	 A1.1 Windows of habitable rooms with an outlook to windows of habitable rooms in adjacent development within 10 metres: Have a sill height of 1.5 metres above floor level; Have a fixed obscure glazing in any window pane below 1.5 metres above floor level; Are offset a minimum of 1 metres from the edge of the opposite window; or Have screens which obscure the view from habitable room windows, balconies, stairs, landings, terraces and decks or other private, communal or public areas within a development into private open space and/or habitable rooms of existing residential accommodation. A1.2 Screens are solid, translucent or perforated panels or trellis which: Have a minimum of 25% openings; Are of durable materials such as galvanised steel, iodised aluminium or treated timber; and Are painted or coloured to blend in with the surrounding environment. A1.3 Windows and balconies do not overlook more than 50% of the private open space of any adjoining residential accommodation. A1.4 Balconies on the first floor are screened to a height of 1.7 metres above the finished floor level along the side and rear boundaries to prevent noise and overlooking.

Draft Development Control Plan – Bindari Estate

Performance criteria The objectives may be achieved where:	Acceptable solutions The acceptable solutions illustrate one way of meeting the associated performance criteria:
P2 Development is adequately protected from noise.	 A2.1 Development with frontage to Hennessy Drive is constructed to ensure habitable rooms are not exposed to noise levels in accordance to the standards contained in the Noise and Vibration under Development near Rail Corridors and Busy Roads – Interim Guideline 2008. A2.2 Development is constructed to ensure habitable rooms are not exposed to noise levels in excess of the standards contained in the Australian Standard AS3671 – Road Traffic.
P3 Development achieves an acceptable noise environment and reduces the impacts of noise on sensitive receivers.	 A3.1 Noise attenuation measures must not adversely impact upon passive surveillance, active street frontages and energy efficiency. A3.2 The use of physical noise barriers may be supported where it can be demonstrated that the following mitigation measures (in the listed order), are not able to adequately attenuate the noise source: Locating less sensitive land uses between noise source and the sensitive receivers; Using the built form to act as noise barriers; Incorporate noise mitigating building façade treatments and locating bedrooms, main living areas and principle private open space areas away from the noise source.

Element 8. Vehicular Access and Car Parking

Objectives

- Development is provided with adequate and convenient parking for residents, visitors and service vehicles;
- Street and access ways provide safe and convenient vehicle access to dwellings and can be efficiently managed; and
- Development is designed to not create parking and traffic concerns for surrounding development.

Perf The whe	· ·	Acceptable solutions The acceptable solutions illustrate one way of meeting the associated performance criteria:	of
P1	Car parking is provided according to projected needs, the location of the land and the characteristics of the immediate locality.	 A1.1 Car parking complies with the requirements of Chapter 3.5 of the Dubbo DCP 2013. A1.2 Dwelling houses and dual occupancy development have the following vehicle parking: One bedroom dwelling – one car parking space per dwelling, situated behind the from building setback, and Dwelling with two or more bedrooms – two car parking spaces per dwelling. At least on of the required spaces shall be situated behind the front building setback. A1.3 Driveways are located clear of stormwater pit street light poles, water meters and landscaping 	nt ng nt vo ne ed
P2	Car parking facilities are designed and located to conveniently and safely serve users including pedestrians, cyclists and vehicles.	 A2.1 The layout and dimensions of car parking area access ways, driveways, roadways an manoeuvrability areas comply with Australia Standard AS2890.1-2004, AS2890.2 an AUSTROADS. A2.2 Access ways and driveways are designed to enably vehicles to enter the designated parking space is a single turning movement and leave the space in no more than two turning movements. 	nd an nd Ile in
Ρ3	Driveways, car parks and access points are of a suitable construction.	 A3.1 Car spaces, access ways and driveways ar formed, defined and drained to a Council drainag system and surfaced with: An all-weather seal such as concrete coloured concrete, asphalt or mortare pavers; and Stable, smooth, semi-porous paving materiation (such as brick, stone or concrete pavers) lait to the paving standard of light vehicle use. 	ge ie, ed

Draft Development Control Plan – Bindari Estate

Element 9. Waste Management

Objective

• Waste disposal is carried out in an environmentally responsible and sustainable manner.

	ormance criteria objectives may be achieved where:	Acceptable solutions The acceptable solutions illustrate one way of meeting the associated performance criteria:	
P1	Construction approaches and techniques minimise waste.	A1.1 A Waste Management Plan is included with any development application. It must include accurate, site specific details in relation to demolition/site preparation, construction, use of premises and on-going management as applicable.	
P2	Domestic solid waste is disposed of in an environmentally responsible and legal manner.	A2.1 Development participates in Council's garbage and recycling materials collection service.	
Р3	Adequate space is provided to store waste collection bins in a position which will not adversely impact upon the amenity of the area.	A3.1 Sufficient space is provided on site for loading and unloading of wastes. This activity is not be undertaken on any public place.	
		A3.2 Development has a sufficient waste collection area at the front of the lot that is suitable for the storage of three bins to be collected that doesn't obstruct traffic flows, vehicle entry to the property, pedestrian movements or landscaping.	
		A3.3 Garbage bin storage and collection areas are located behind the front building line and are screened from view.	

Draft Development Control Plan – Bindari Estate

Element 10. Detached Development (Outbuildings, Sheds and Garages)

Objectives

- Detached development, outbuildings, sheds and garages integrate with development on site;
- Development maintains appropriate private open space;
- Development is of a scale, size and character that is appropriate for the urban environment and the size of the lot; and
- Development does not detrimentally impact upon the amenity of adjoining residents.

Perf	ormance criteria	Acceptable solutions
The	objectives may be achieved	The acceptable solutions illustrate one way of meeting the
whe	ere:	associated performance criteria:
P1	Detached development is of a height reflecting its intended use and in keeping with the urban environment.	 A1.1 Detached development has a maximum height of 4.5 metres above existing ground level. Note: Building height is defined in the Dubbo Regional LEP 2022
P2	Detached development has a floor area that is proportionate with the size of the lot, and maintains sufficient private open space.	 A2.1 The maximum gross floor area of all detached development is 180m². A2.2 Detached development maintains the overall minimum Principal Private Open Space and Private Open Space area in accordance with Element 4: Private open space.
P3	Detached development is appropriately sited to minimise impacts on the streetscape.	A3.1 Detached development is located behind the building line of a dwelling house that is adjacent to any primary road or secondary road.
		A3.2 Detached development maintains the setback requirements of Element 2.

Draft Development Control Plan – Bindari Estate

Element 11. Environmental Management

Objectives

- Development minimises the risk to life and property associated with the use of land;
- Development is compatible with the flood and bushfire risk of the area;

Performance criteria The objectives may be achieved where:		Acceptable solution(s) The acceptable solutions illustrate one way of meeting the associated performance criteria:
Floo	ding	
P1	Development is adequately protected from the impacts of flooding.	A1.1 The finished floor level of residentia development is above the flood planning level.
		A1.2 Residential development can be accessed without traversing the flood planning area.
		A1.3 Development on flood prone land complies with Council's Flood Prone Land Policy and relevant design specifications.
Bush	ifire hazard	
Ρ2	Development on bushfire prone land is designed with a simple roofline and a minimum of angles.	A2.1 Development on land identified as bushfire prone complies with the bush fire protection measures in the <i>NSW RFS's Planning for Bush Fire Protection Guideline 2019</i> (o equivalent).

Draft Development Control Plan – Bindari Estate

2.3. Landscaping Controls

This section is designed to ensure landscaping can be strategically developed and maintained to optimise the standard of the estate's presentation, and increase its attractiveness to both potential residents and visitors. Landscaping can help define boundaries, reduce traffic speeds and provide shade.

The objectives of this section are:

- Landscaping provides a pleasant, safe and attractive level of amenity;
- Development preserves significant trees and natural vegetation;
- Landscaping is appropriate in nature and scale for the site and the local environment;
- Landscaping is aesthetically pleasing, cost effective and has minimal risk to the public; and
- Landscaping softens the visual impact of development.

Performance criteria The objectives may be achieved where:		Acceptable solutions The acceptable solutions illustrate one way of meeting the associated performance criteria:	
P1	Landscaping is functional and meets user requirements for privacy, solar access, shade and recreation.		
P2	Landscaping is designed and located to not negatively impact on built infrastructure, development on the site or development adjoining the site.	A2.1 Landscaping is provided in accordance with the requirements of a Landscaping Schedule that has been approved by Council's Community, Culture and Places Division.	

Draft Development Control Plan – Bindari Estate

		A2.2	Landscaping does not restrict vehicle sightlines.
		A2.3	The height and density of vegetation at maturity screens and softens the development.
		A2.4	Landscaping incorporates elements such as root barriers or appropriate species to prevent damage to the built infrastructure.
Р3	Development under construction does not damage or destroy trees and vegetation.		During site work and construction, protective measures around trees are provided in accordance with Australian Standard AS4970-2009.
Р4	Landscaping is selected and located to minimise the risk to maintenance personnel, the public, vehicles and pedestrians.	There are no Acceptable Outcomes.	

Draft Development Control Plan – Bindari Estate