

Acknowledgement of Country

Moir Landscape Architecture and sala4D would like to acknowledge the traditional custodians of the lands and waters of Australia, most notably the Wiradjuri Nation, the traditional owners of the lands on which this project resides. We acknowledge their contribution to our community and their deep connection to the land. We pay our respects to Elders, past and present.





landscape architecture · urban design

sala4D Pty Ltd Ph. 0421 860 186 Orange NSW 2800 ACN: 611 054 114

2/25 Sale Street www.sala4d.com shah@sala4d.com.au ABN: 32 611 054 114



Moir Landscape Architecture Pty Ltd Ph.(02) 4965 3500 Studio 1, 88 Fern Street www.moirla.com.au PO Box 111, Islington NSW 2296 ACN: 097 558 908

admin@moirla.com.au ABN: 48 097 558 908

Contents

- **01** Introduction
- **02** Community Consultation
- **03** Context & Analysis
- 04 Master Plan South Precinct
- 05 Master Plan North Precinct

Appendix A

Open Space and Recreation Provision in Dubbo

Issue 01

Revision	Date	Author	Checked	Comment
01	9.03.23	AG	DM	For submission







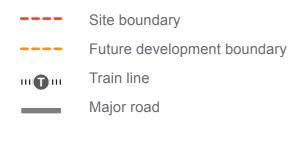
Project Overview

Moir LA and sala4D have been engaged by Dubbo Regional Council to prepare a Landscape Master Plan for Macquarie River's North and South Precincts.

The precincts consist of an important stretch of open space with vital ecological, cultural and environmental functions. The open space includes parkland, active recreation, riparian corridors, movement networks and bushland, drawing users from a wide catchment within the Dubbo Regional Council LGA.

The intent of this project is to:

- Strengthen connections along the river bank and to key destinations;
- Increase utilisation of the river corridor;
- Increase accessibility to the river;
- · Harness key views and connections between the CBD and river;
- Incorporate planned development and strategic frameworks; and
- Improve the riparian vegetation/biodiversity values.







The Plan

Purpose of the Master Plan

The Macquarie River North and South Precincts Master Plan (the Plan) will be the guiding plan for investment by Council in the River precincts to the North and South of the Central Business District River precinct. These are important community spaces now and into the future for the City of Dubbo and hold cultural, sporting, environmental and connectivity values.

The Plan will focus on work to be completed over the next 5 - 10 years, with a recommended review at 10 years, it is understood these assets have a long lifespan and impact upon the City, so the Plan must have a view to the next 100 years or beyond.

To ensure the Plan is sustainable and is a reflection of community aspirations, it will be a synthesis of existing planning documents, Council's management needs, community consultation and best practice design. The first step is to identify the Values of the community and, from that, determine what the Guiding Principles for Design will be. This provides rationale for design decisions that are anchored in the values of the Dubbo community.

Design Process

The Plan will be developed by Moir and sala4D, using the Values, Guiding Principles for Design, other design requirements and best practice urban design methods. The draft Plan will then be presented to the Community and Council for comment and placed on public exhibition.

The comments received over the course of the exhibition period will then be compiled and incorporated into a final Plan.





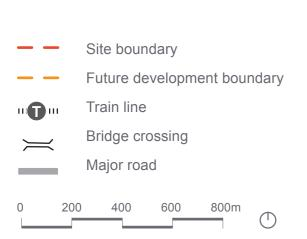




Photographs from Early Intervention Workshop for community consultation, 21 July 2022.

South Precinct

The Southern Precinct includes the eastern side of Macquarie River between Regand Park and the LH Ford Bridge and is generally bound by residential areas to the east. This precinct also extends to the western side of Macquarie River to include Sir Roden Cutler Park and open space between LH Ford Bridge and Serisier Bridge, including Biddybungie Reserve and Lions Park West.





Site Photos - South Precinct

































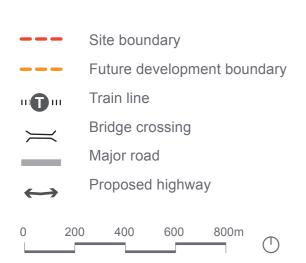






North Precinct

The Northern Precinct includes the eastern side of Macquarie River between Serisier Bridge and Devil's Hole and is generally bound to the east by Brisbane Street and residential areas. The Master Plan also considers the North-West Urban Release Area to the north west of the City's Central Business District.





Site Photos - North Precinct

























Design Foundation

Community Consultation Process

Community consultation is the first step in the design process, used to elicit the values of the people that will use Dubbo's river precincts for years to come; these become the guiding principles for the design.

Dubbo Regional Council is particularly aware of the importance of community consultation in ensuring a project responds effectively to its unique community and, as a result, will have enduring acceptance and value for the region.

The sala4D and Moir team conducted community consultation events in Dubbo on Thursday 21st of July, 1st of September and 11th of October, 2022. They received follow-up emails and phone calls to make comment, all of which have been documented and considered for this summary.

The consultation is detailed in the following section, including the exercises used to understand the community at a deeper level. The information gathered through this process is critical in the development of the design as it gives the design team a background on which to develop a design that meets the needs of the community.











Photographs from Early Intervention Workshop for community consultation, 21 July 2022.

Community Design Values

1. Conceptual Values

To start the workshops sala4D uses a warm-up exercise to remind participants of the value of planning for the whole community and how most people have very similar needs. The answers to the three questions asked at each workshop are listed in the table on the following page.

The three questions were:

Write down a fond memory of where you grew up?

When do you feel part of your community?

If you could do one thing for your community, what would it be?

In their response to their questions about a fond childhood memory; workshop participants overwhelmingly mentioned outdoor activities, with particular reference to playing, swimming and fishing in rivers, within the setting of the Australian bush; we have summarised this as "Outdoor activities in a bush setting". Key value: public open space, and the natural environment.

Community participants also highly valued connection with their community through participating in sports and local events and as they interacted in public open space; we have summarised this as "Participation and interaction". The community felt included when they walked along the Macquarie River paths, enjoying the natural environment. This is important for showing the types of spaces that should be provided in the master plan. Key value: Interaction with others

Lastly, participants expressed a desire to see Dubbo maintain its public open space, restore the river environment and encourage events to come to Dubbo, including sporting events. We have summarised this as: "Open space improvements, sporting events and river environment restoration". Key value: Long term viability

2. Image Values

sala4D then moved to an image page exercise designed to uncover subconscious preferences, free from the burden of vocabulary. The image page exercise results are shown on the next few pages and revealed the following ideals from participants:

Activity

- Maintain & enhance sporting amenity
- · Provide access to water
- Provide a hierarchy of path types throughout the parkland

Design & Aesthetic

- Enhance the riparian corridor
- Use natural materials
- Provide wetland environments

Amenity

- Provide basic park amenity
- Increase bushland area
- Provide better connections

3. Descriptive Word Values

The second dot exercise asked participants place three dots on each of two pages of words. One page was for Regand Park and one for the Police Paddock. The questions on each page were:

What is the most important future use of Regand Park?

What is the most important future use of the Police Paddock?

Responses for Regand Park were predominantly "Restoring Nature" and "Wilderness Close to City", the next most common selections were "Rugby Fields", "Sporting Infrastructure" and "Open to All", then "Bicycle Links" and "Lots of Paths".

Responses for the Police Paddock were mostly "Connection to River" and "Regenerating Native Vegetation", the next most common selections were "Playing Fields", "Car Parking", "First Nations Culture" and "Club Houses".

These answers are all consistent with other exercises but provide another level of detail specifically for Regand Park and for the Police Paddock. In particular 18 people indicated sporting infrastructure and fields were important for Regand Park, while this number was only 11 for the Police Paddock; this could be reflective of the codes of sport represented at the meetings but may indicate a strong desire to protect the native vegetation at the Police Paddock.

4. SWOT Analysis

The final exercise in each workshop was a site analysis SWOT exercise with the participants identifying strengths, weaknesses, opportunities and threats for the Macquarie River north and south precinct. These findings are included in the SWOT Analysis Plans.

The main results from the consultation SWOT analysis, combined with on-site analysis and comments from various stakeholders are:

- Opportunities for improving walkability from the CBD to the river, and linkages along and to the river should be enhanced and developed in the master plan and should consider the following:
- Taronga Western Plain Zoo
- Miriam Hill (south of the river)
- Macquarie Street (through the residential areas and retirement homes)
- From Serisier Bridge to Devil's Hole
- North West land release
- "It's precious what we've got" and it's recognised by the community that it needs to be managed and restored
- There is a need for a cultural space on the river to integrate the cultural heritage of the Tubba-Gah and the broader Aboriginal community of the Dubbo area into Macquarie River north and south precinct
- There is opportunity to interpret the historic and cultural past through integrating interpretive signage and artwork throughout the parkland
- It was identified that West Dubbo is a growth area where there is a need for greater sport and park amenity to cater for the population increase
- Many of the sporting ovals and fields have parking constraints and traffic congestion, raising safety issues due to the conflict between vehicles and pedestrians. The Macquarie River does not alleviate this pressure as there are restricted access points
- Many of the sport facilities require expansion and upgrade which needs to be considered in the master plan
- The river is a dynamic element within the CBD and is constantly changing, as seen in the recent floods.

1. Conceptual Values

CONCEPTUAL VALUES

Fond memory of where you grew up?

- Admiring the beautiful hills around me on the family farm
- Spending countless hours with siblings in a creek area then called 'Black Flat"
- Walking through paddocks & foraging for mushrooms
- Fish & chips at Victoria Park
- Summer swimming at the Macquarie River
- Outdoors with family
- G Lots of open space and plenty of birds
- Z Exploring the neighborhood and climbing trees
 - Playing barefooted in the bush and creek with my brother
 - Open space
 - Town pool
- Baradine-Coonabarabran open space, Warrumbungles
- ဟ Big loop, bike/walking track around local wetlands - dog \supset
- Swing and playset with half court
- Playing sport
- Safe, playing with friends, sport, adventure
- Mix of sports and friends
- Living in the bush, nature, bush walking ဟ
- Swimming in the Macquarie River ш
 - Going to sporting events at Riverbank as a child
- ->
 - Spending time at Brewarrina Weir after school with dogs in summer during sunset
- Lazy days on the Lachlan River in summer swimming, ⋖ swinging on ropes, floating down on tubes
- Playing safely at parks, pools etc
- Boating, fishing, swimming in the river 0
- Playing sport hockey 0 '
- Being around river systems 0
 - Outside on the farm with my grandfather
- ⊃ . Playing in the bush as a kid
 - Roaming freely in the wilderness
 - On my dairy farm
 - Playing in parks for birthday parties
 - Playing football/cricket with my neighbours in our cul-desac


When do you feel part of your community?

- Engaged in an activity or event a bush walk, mingling at a market, enjoying a concert or other cultural event
- Always, but never more than when I walk on the Macquarie River with the birds and wonder of the River Red Gums
- Walking along the river, visiting reserves and conservation
- Assist in community work that makes Dubbo a better place to live
- Playing sport or involved/ supporting in community events
- Being with like-minded people
- When I go out, know people, part of community groups
- When helping out at various groups
- Living in it
- When councillors acknowledge my emails and DRC makes decisions reflecting community consultation
- Engaging in social and sporting events, open spaces
- Whilst doing community activities, sport, kayaking, dinners
- When working with groups to provide an event or facility that will benefit the community going forward
- When I become involved
- Playing sport and community events, markets
- T 10 | When engaged in community events - sport, cultural
- During sports/community events
- When we work towards common goals
- Being involved in organisations
- Volunteering for Rivercare Group
- When I am involved with sport and volunteering with sport and other activities
- Sporting, social, being heard
 - When I'm involved in major events like the Dubbo Stampede
 - When we are gathered to look after local places e.g. planting trees together, picking up rubbish
 - When it is inclusive and welcoming, when it is diverse and respects all cultures
- Playing sport
- Playing sport, contributing to clubs
- When I am at or involved in netball

If you could do one thing for your community, what would it be?

- Maintain open space around the Macquarie River
- Assist in providing strategic direction for an appropriate tree preservation order
- Bring greener spaces to areas of Dubbo that invite members to walk ride, play etc
- Incorporate endemic plant species to the area
- Actively make it better for future generations to enjoy
- Strengthen community engagement via sporting clubs
- Take everyone for a bush walk and teach them about their local environment
- Leave it a better place for future generations
- Protect it from development, especially bad development
- Make Dubbo a great place and great sports facilities
- Change the staff and councillors at DRC so that they are people who value the environment over business and
- development Involve more participants in well managed and organised sporting activities
- Help younger people become better adults
- Fix stairs at Terramungamine Reserve
- Involve more people, particularly women and teenagers Σ in active recreation
- Volunteer
- Create more sporting fields, improve sporting facilities
- Strong investment in environmental and green spaces
- Leave a healthier environment for younger generation
- Bring more events, sporting etc to town
- Increase community awareness of the river environment and facilitate communal advocacy
- Improve the hockey fields provide a second turf
- ⋖ Slow/ stop pollution growth to favour or look after what little native habitat we have left
- Stronger environmental values, actions and expenditure by Dubbo Council
- Save our passive green spaces and environmental restoration of the riparian zone
- Help restore riparian environment of Wambuul Macquarie River
 - Create a state of the art sports precinct

2. Image Values - Design& Aesthetic



Macquarie River North and South Precincts - Master Plan Report

2. Image Values - Activity



2. Image Values -Amenity














































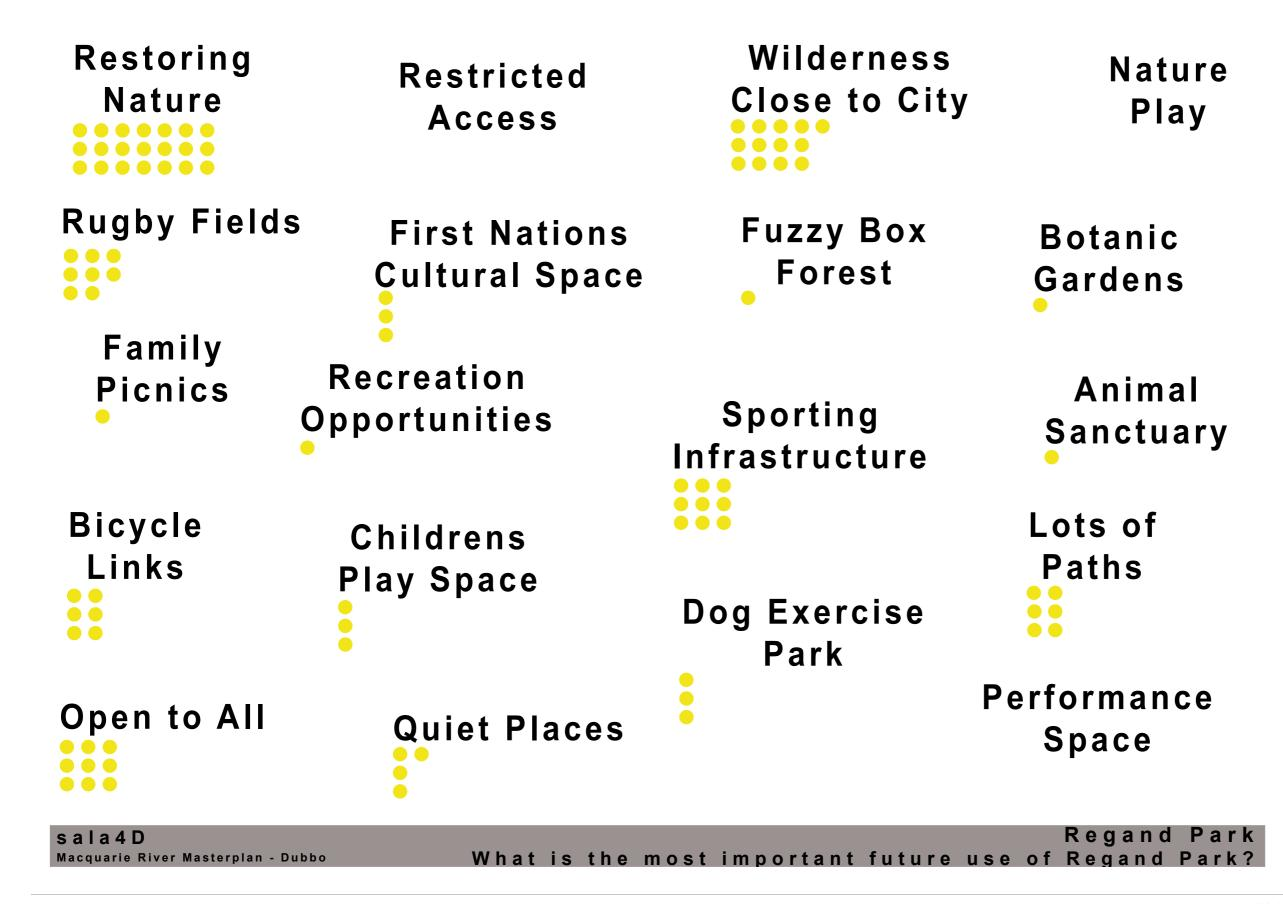




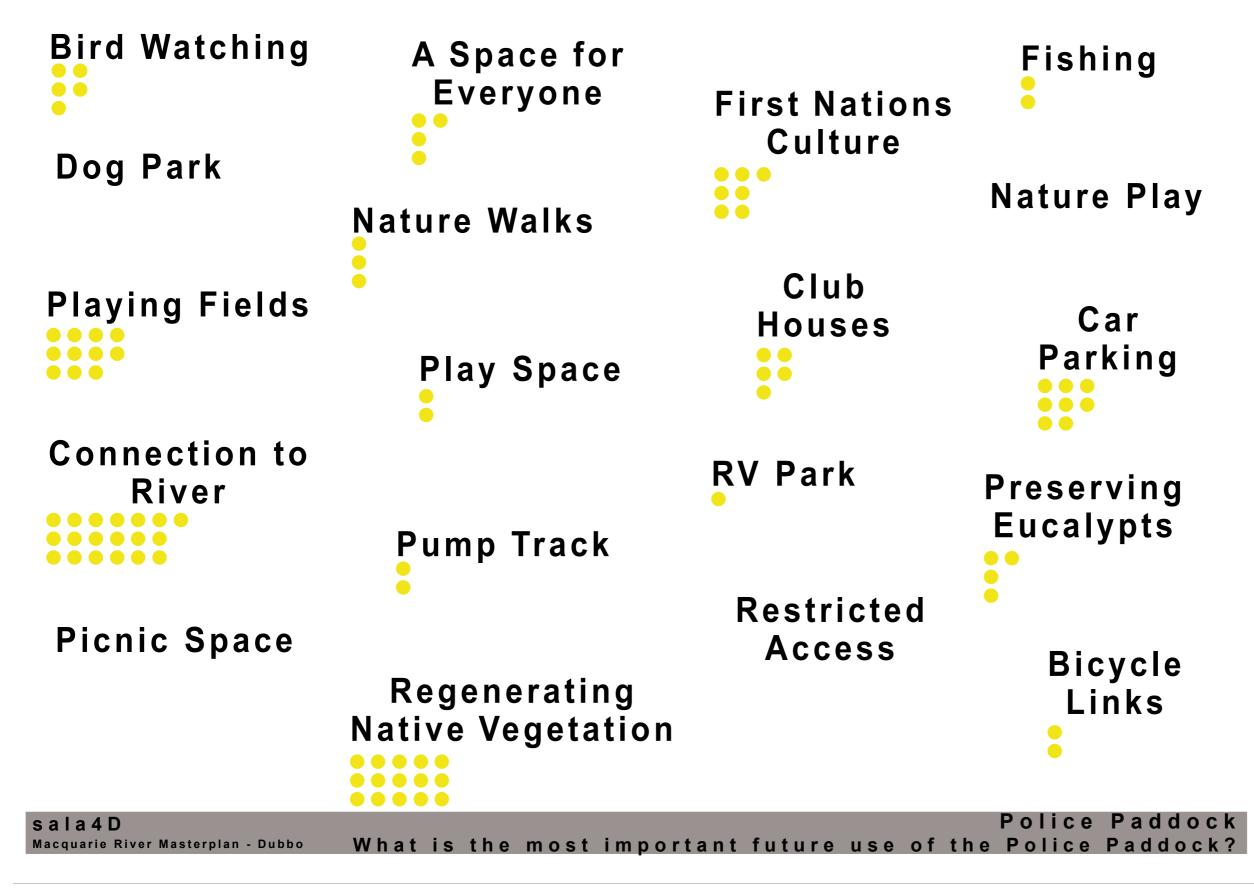
Macquarie River Masterplan North & South Precincts - Community Consultation

Amenity-what it provides

3. Descriptive Word Values - South Precinct



3. Descriptive Word Values - North Precinct



4. SWOT Analysis - South Precinct

FISHING SPOTS

- · Caroline Reserve
- Regand Park
- Sandy Beach
- These steps provide important access for the Tri Club, Titan Macquarie Mud Run and fishing access for children

DRAGON BOAT/ KAYAKS

 Access between storage and Sandy Beach for racing along River

TRIATHLON STAIRS

 Opportunity to create triathlon stairs which utilises the topography

TAMWORTH BRIDGE

- A raised bridge that has changed the behaviour of the river
- Water scours less on the inside bend, but scours more on the outside bend
- Recent floods have resulted in the bank collapsing and trees being washed out

TREE PLANTING

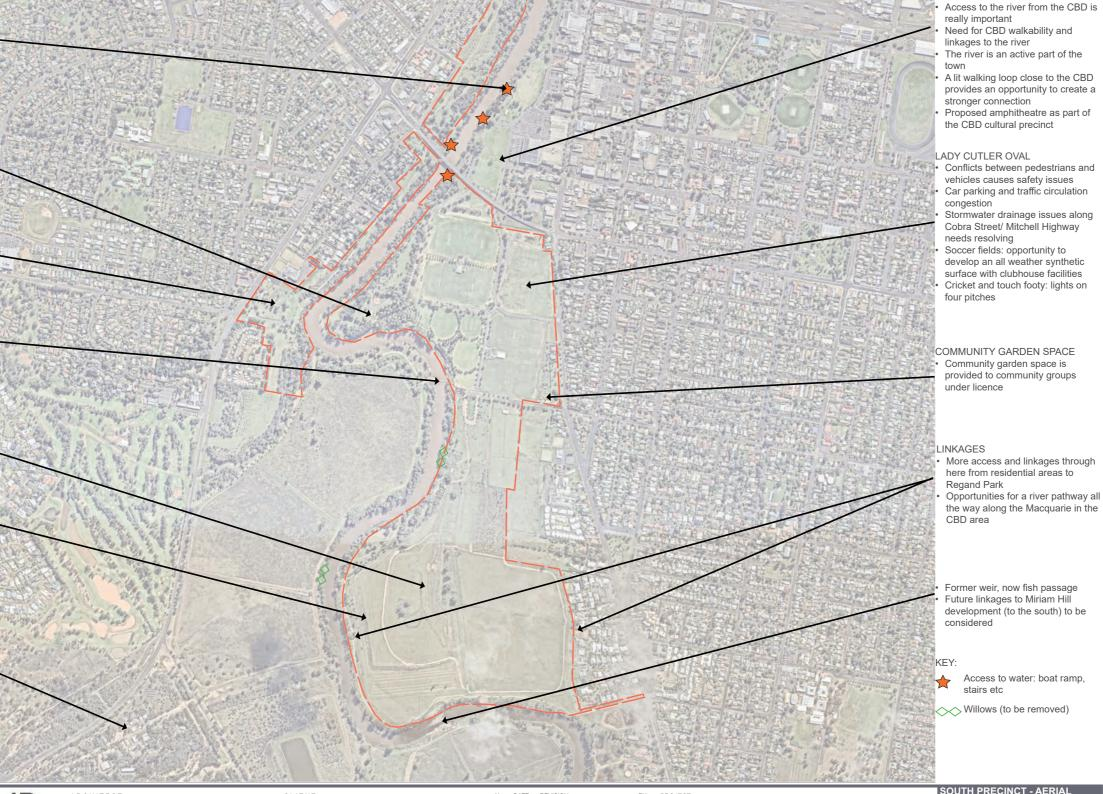
· Planted 2500 trees

REGAND PARK -HISTORY

- Chivels a former dairy
- Market gardening occurred here (up until the 1960s)
- There is no interpretive signage
 MUD RUN
- Been running for 10 years and raised over \$900K
- 1600 people come to participate in the mud run on 27 March
- Fitness modules, mud holes (filled back in after event)

TARONGA WESTERN PLAINS

 Macquarie River Masterplan to tie in with the Zoo Masterplan; it's linkages, cultural connections and story







ARCHITECT:
ENGINEER:

C L I E N T: Dubbo Regional Council No: DATE: REVISION:

PROJECT:
Macquarie River North & South Precincts Master Plan
Macquarie River



CBD & RIVER CONNECTION

4. SWOT Analysis - North Precinct

NORTH WEST LAND RELEASE

- Major growth area where land will come forward over the next 5 years
- approx. 1800 blocks proposed
- New bridge proposals: Newell Highway Upgrade and bridge from River Street to Bunglegumbie Road
- West Dubbo is a growth area where there is a need for greater amenity and organised public open space

POLLUTION MANAGEMENT

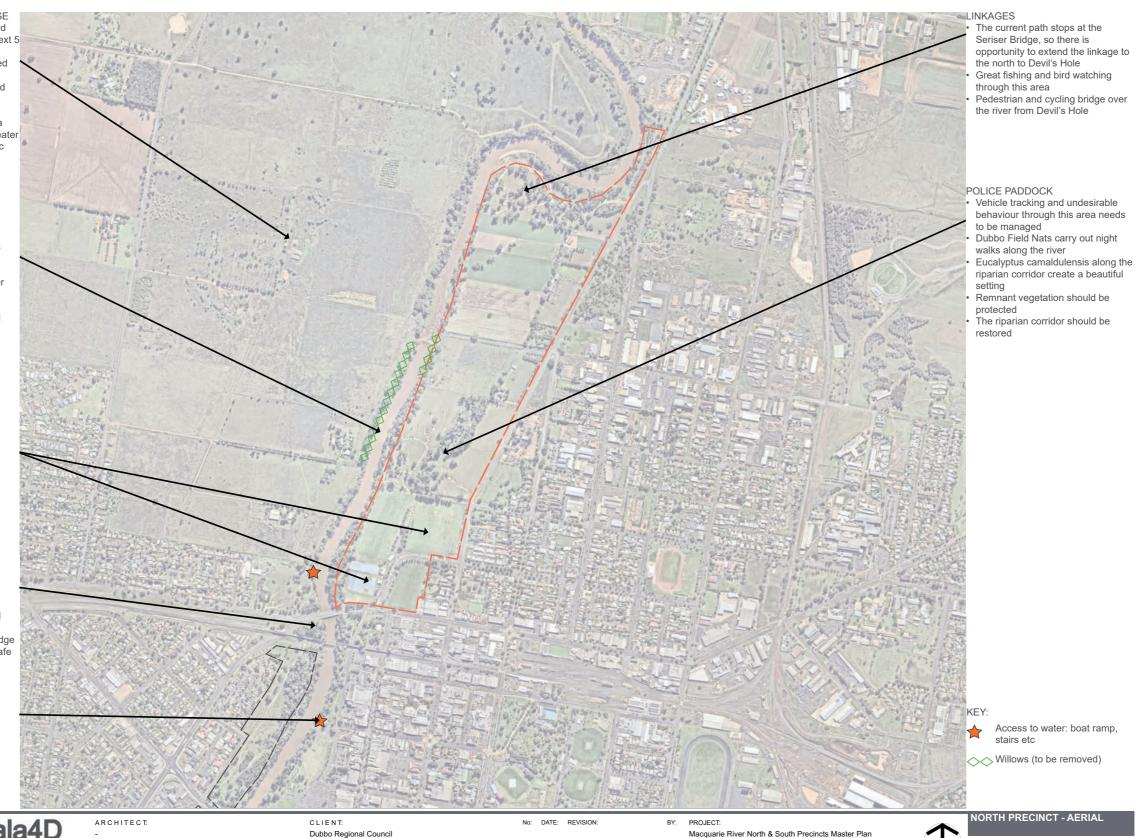
- There is a need for litter prevention and design
- Events held need to address rubbish removal
- Gross pollutant traps are required on every stormwater outlet
- · Willows to be removed
- Carp muddy up the river and increase bank erosion

BOB DOWLING PARK

- Netball courts
- Cricket and touch football Steep access to the river
- Cricket nets on the corner of Brisbane Street
- Parking issues and traffic congestions

FORMER WIRADJURI PARK

- Wiradjuri Park has been relocated to Dubbo Regional Botanic Gardens
- There is a need for a cultural space on the river
- The space under Seriser Bridge is undesirable and feels unsafe
- · Good vehicular boat access



NOTE: DRAWING PURPOSES FOR APPROVAL ONLY. NOT FOR CONSTRUCTION.

Macquarie River Dubbo, NSW

Status: For Consultation

ORIGINAL DRAWING AT A1. Drawn By: AG Drawing No. Checked By: AL Approved By: DM BP04

ENGINEER:

Guiding Principles for Design

The Brief

The key outcomes identified by the brief for the Plan are:

- Ensure connectivity of the eastern bank is integrated with the adopted Macquarie River CBD Master Plan, Events Precinct on Ollie Robbins Oval and the Legacy Shared Pathway Project;
- Strengthen the connections to the future North-West Sub-division and look for value-add opportunities;
- Increasing utilisation of the river corridor by better defining the current precincts;
- Increase accessibility to the river through the development of pedestrian, cycle and vehicular networks that cater to a diverse range of demographics and abilities;
- Harness key views and connections back through to the CBD (Macquarie Street) and along the river;
- Improve the riparian vegetation/biodiversity values throughout the riverine corridor; and
- Identify wayfinding and interpretive signage opportunities.

The Plan should deliver the outcomes identifies in the brief but add to these the results of the community consultation. It is the unique nature of the environment and community that will provide the design with a genuine sense of place and therefore from where the design should stem.

Although the consultation was conducted with a select and relatively small group, the stakeholders who took part represented the most opposing views expected throughout the community. Yet, the conversation was constructive and largely cohesive in a joint desire to improve the natural environment while ensuring sporting amenity is managed. Most agreed that traffic issues inhibit further development of sporting amenity where insufficient streets and parking can be provided.

The consultation has provided us with a set of design principles and values that can be used to inform the design process both in broadscale planning and in detailed design.

Key Values and Guiding Principles for Design

Based on the findings from the community consultation, the following key values and guiding principles should be used in the design of the Macquarie River North and South Precincts Master Plan. They form a useful rationale that ground the project in the values of the community and provides a basis for future design stages.

Key Values:

- · Public open space, and the natural environment
- Interaction with others
- Long term viability

Guiding principles

SPORT: Maintain and enhance sporting amenity

SWIMMING AND FISHING: Provide access to water for swimming and fishing

PATHS: Provide a hierarchy of path types throughout the parkland

RIPARIAN: Enhance the riparian corridor

NATURAL: Use natural material

WETLAND: Provide wetland environments

AMENITY: Provide basic park amenity

ENVIRONMENT: Increase bushland area

WATER: Provide better connections to water

Guiding Principles for Design





















Survey Results

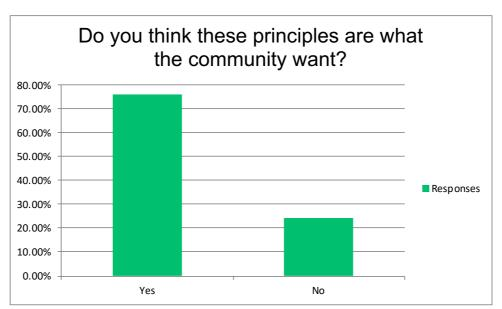
Survey

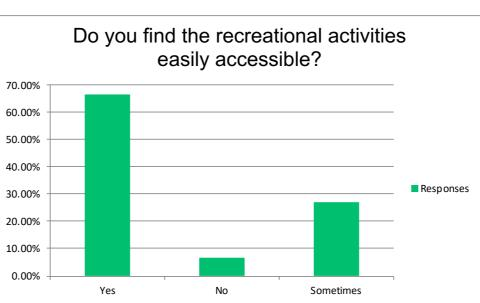
An online survey was conducted from the 1st of September to the 4th of October, 2022, using a questionnaire developed in consultation with DRC.

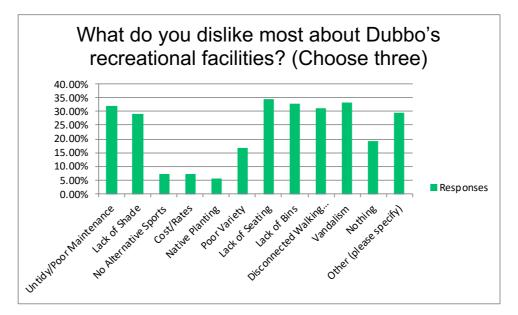
Questions were developed to ascertain which recreational facilities and open space elements were most readily accessed, utilised and valued by residents and visitors of Dubbo and to determine the shortfalls in Dubbo's open space and recreational facilities that could perhaps be incorporated into the development of the Macquarie River Master Plan.

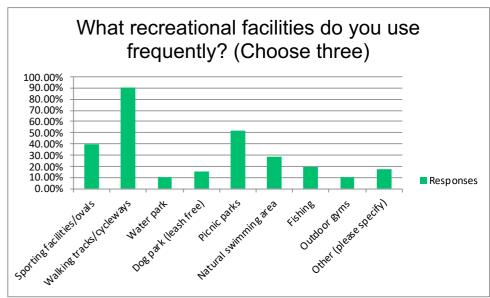
The questionnaire consisted of questions related to open space, active recreation, play, amenity, safety, access and environment.

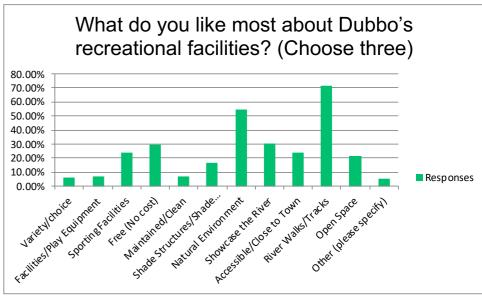
Three spatial concept plans were also presented to the community and respondents were asked to rank these in order of preference.

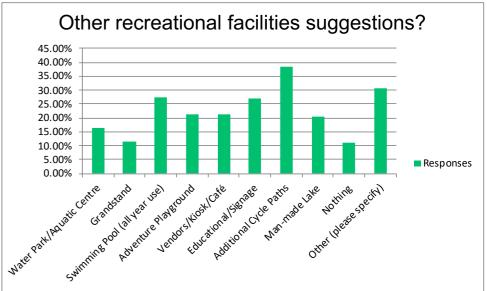


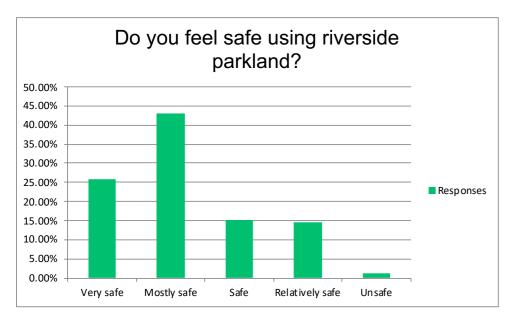


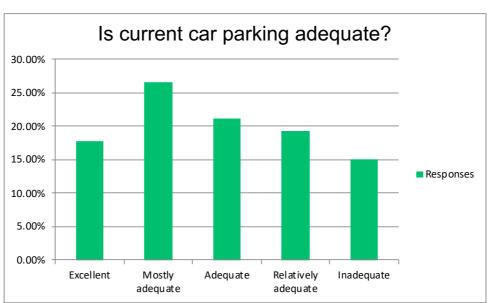


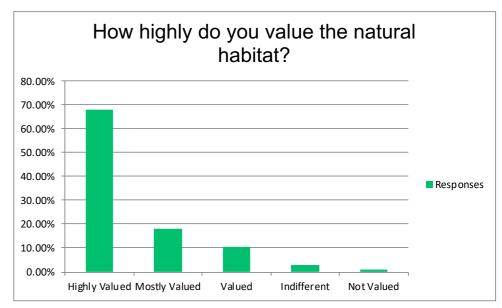


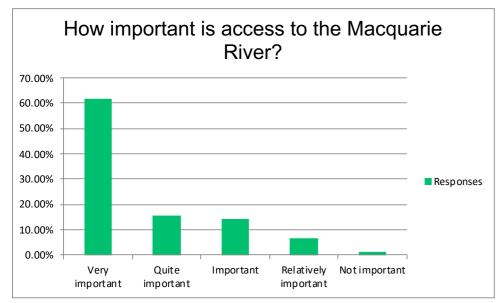


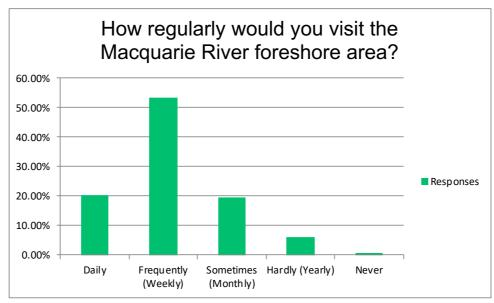


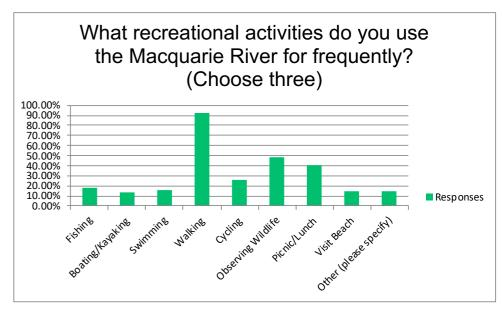


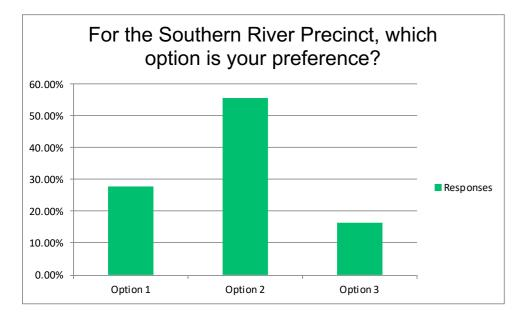


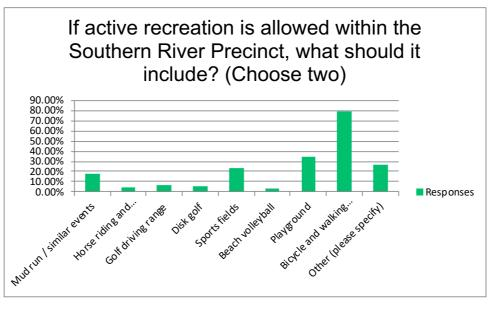


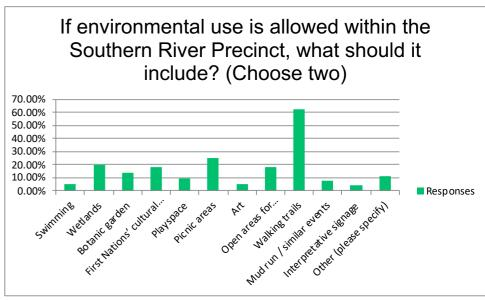


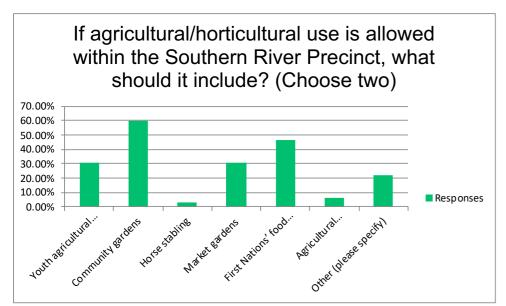


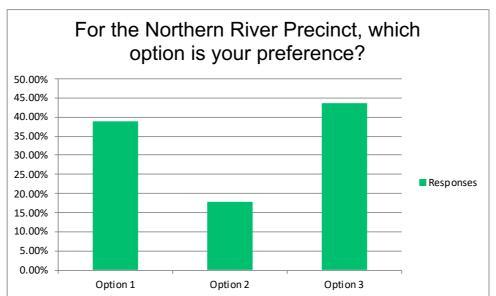


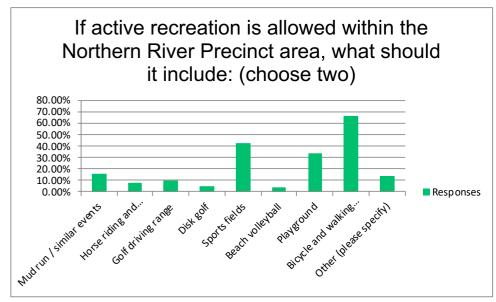


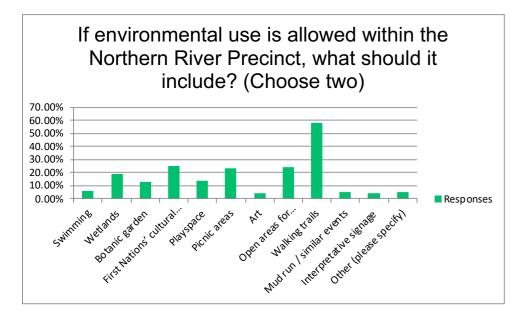


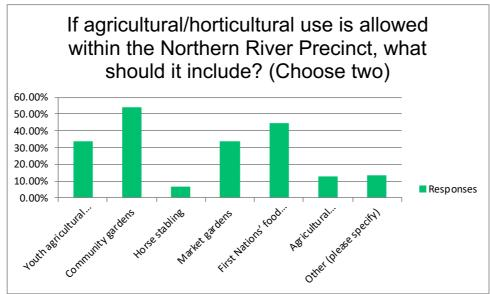


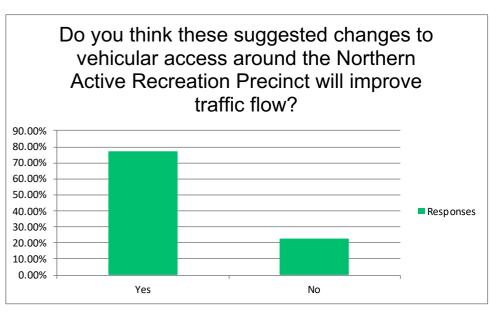


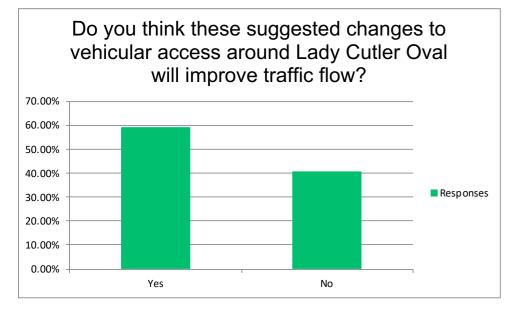


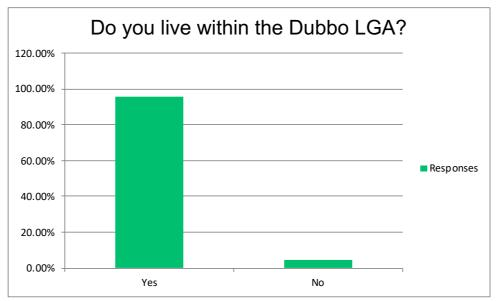














Access & Movement

Site boundary

Future development boundary

Major road

Train line

Eridge crossing

Proposed highway

Major pedestrian open space connections

Off-road / riverfront connections

River access

- - Future desired pedestrian link



Existing Open Space



*Source: DRC Dubbo Open Space Masterplan 2018

Regional open space*



Environment

Site boundary

Future development boundary

Major road

Train line

Bridge crossing

Contour line

Native biodiversity

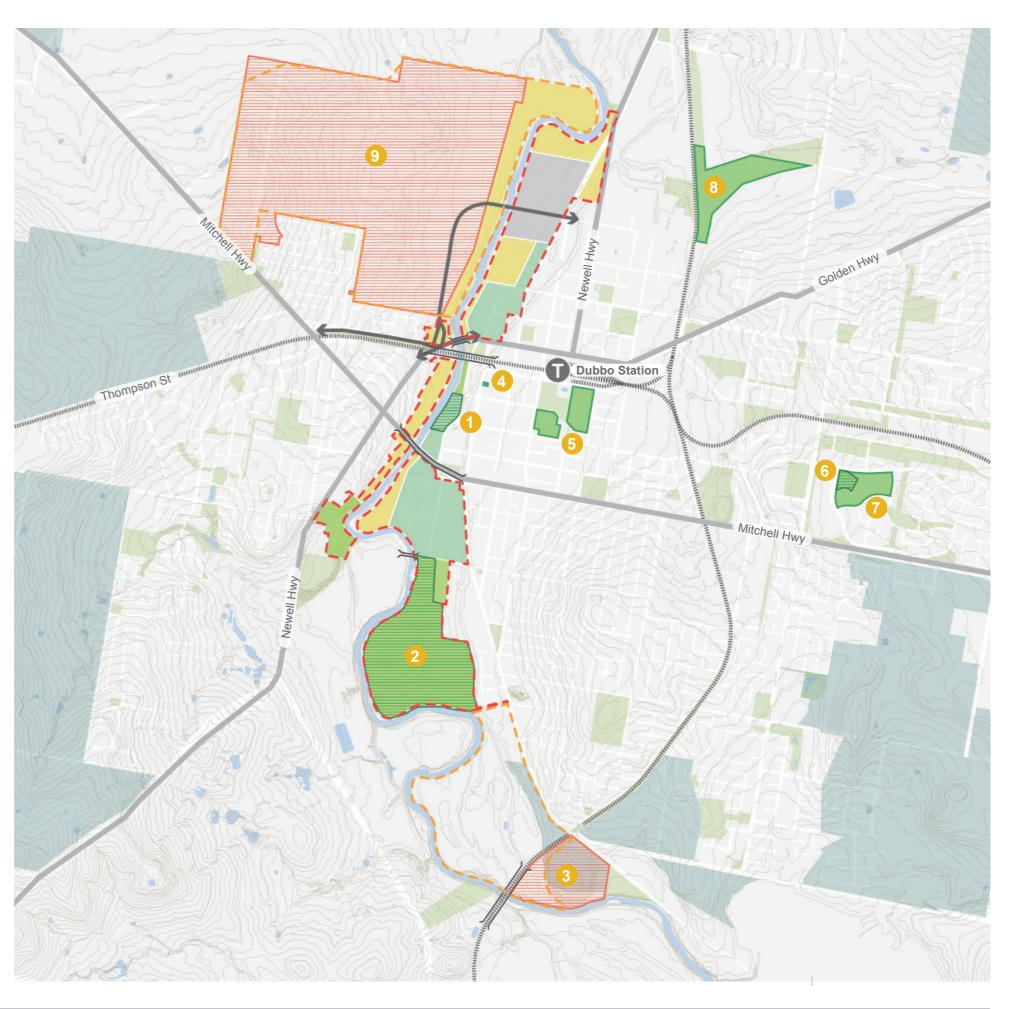
Flood planning area (DRC LEP 2022)

Vegetation corridor - 300m offset



Land Use & Development





Key Destinations

Site boundary

Future development boundary

Major road

Train line

Bridge crossing

Business centre*

Airport Precinct*

Hospital Precinct*

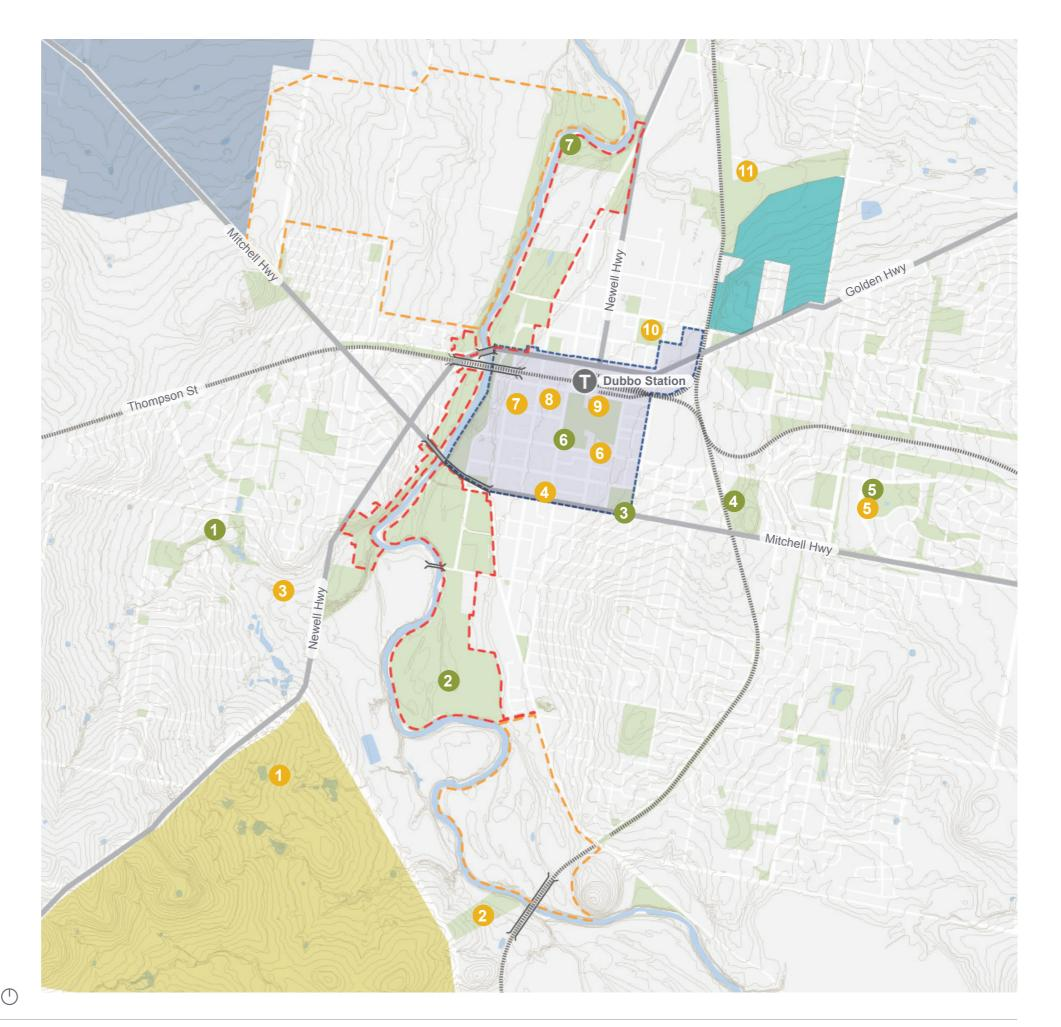
Zoo Precinct*

Cultural and recreational destinations

- 1 Taronga Western Plains Zoo
- Dundullimal Homestead
- 3 Dubbo Golf Club
- 4 Macquarie Conservatorium
- Dubbo Regional Botanic Garden and Japanese Gardens
- 6 Western Plains Cultural Centre
- 7 Old Dubbo Gaol
- 8 Dubbo Regional Theatre and Convention Centre
- 9 Dubbo Aquatic Leisure Centre
- Barden Park Athletics Complex
- Dubbo Regional Cycling Facility

Open Space destinations

- 1 Delroy Park
- 2 Regand Park
- 3 Elston Park
- 4 Apex Oval
- Wiradjuri Garden and Elizabeth Park
- 6 Victoria Park
- 7 Devils Hole



^{*}Source: DRC Strategic Plan 2020

Heritage

Site boundary

Future development boundary

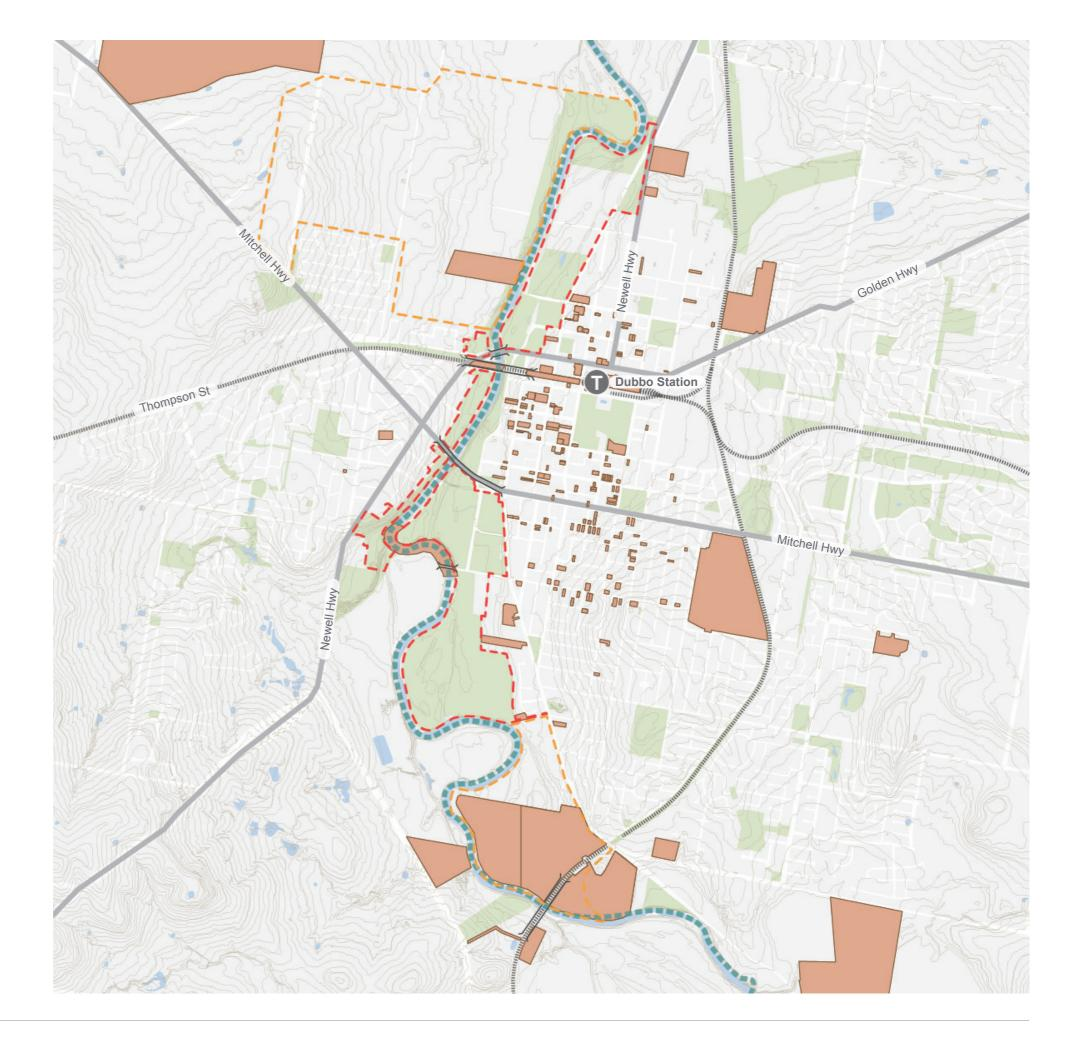
Major road

Train line

Eridge crossing

General Heritage Item (DRC LEP 2022)

Shared European and Indigenous cultural significance of the Macquarie River



1961 Aerial Image

Site boundary



North Precinct Vehicular Movement

Site boundary

Train line

Bridge crossing

Proposed highway

Major road

Secondary road

Internal road - sealed

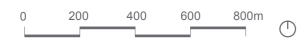
Internal road - unsealed

Carpark

Site access

Signalised intersection





North Precinct Pedestrian Movement

Train line

Bridge crossing

Proposed highway

Major road

Secondary road

Internal road - sealed

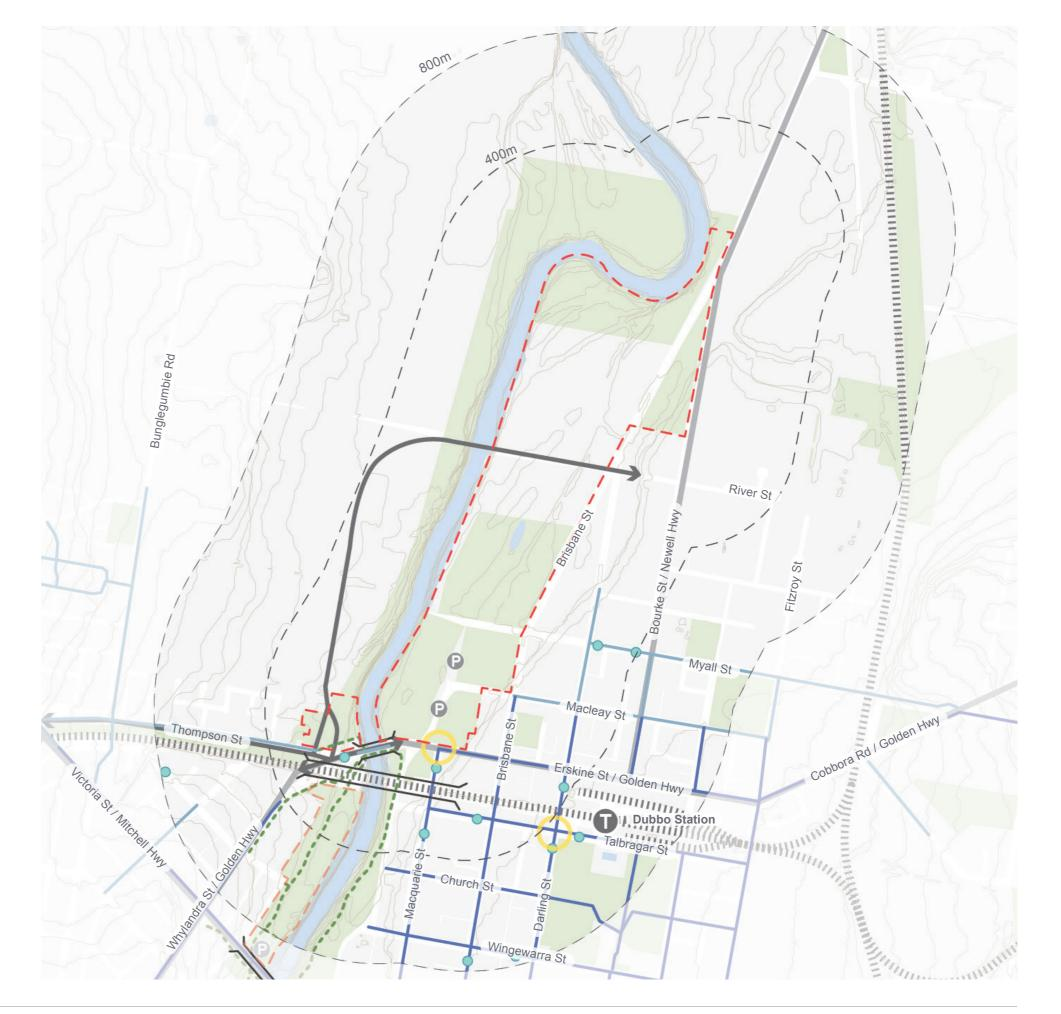
Off-road/riverfront access

Bus stop

Carpark

Signalised intersection

Walking catchment





North Precinct Cycle Connectivity

Site boundary

Train line

 \longrightarrow Bridge crossing

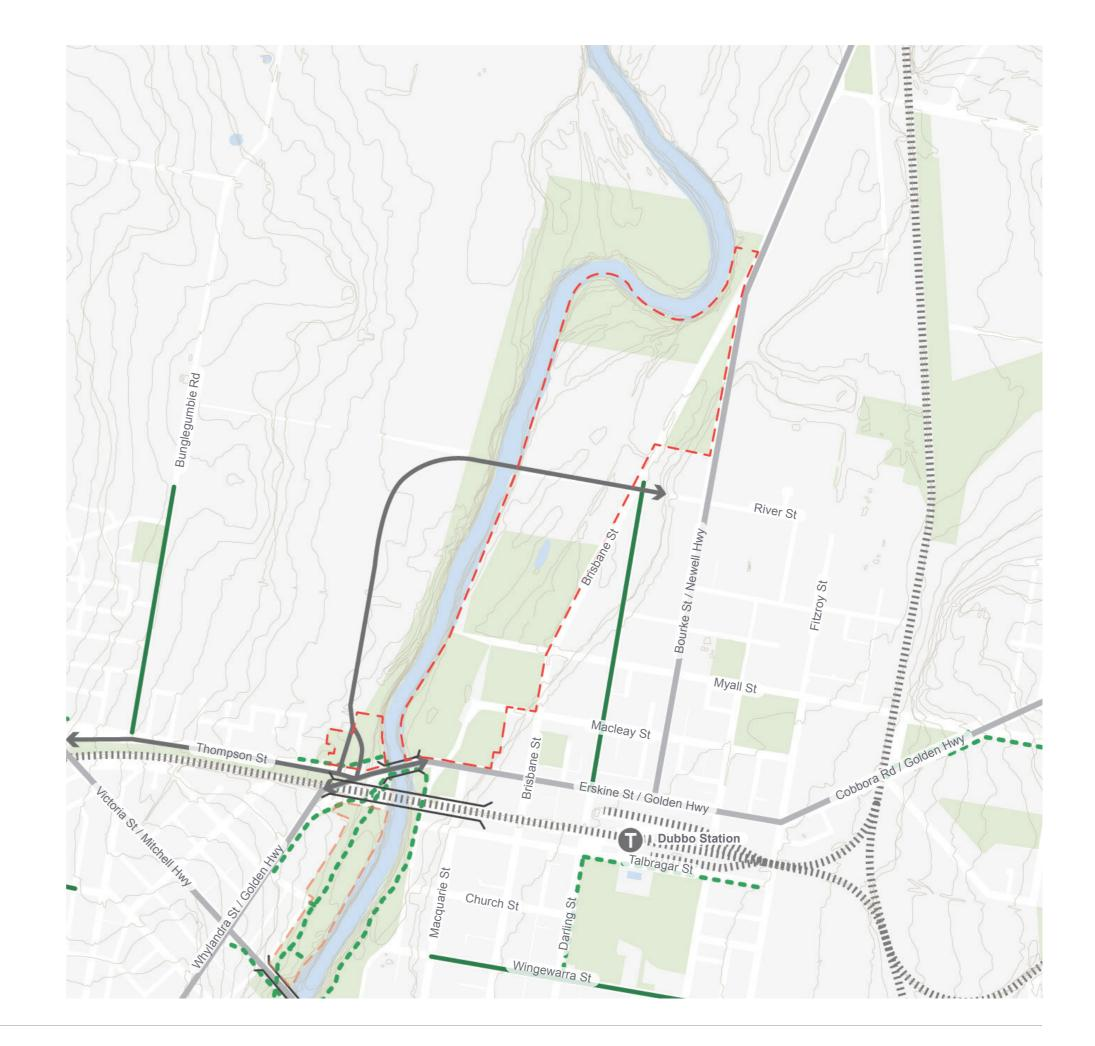
Proposed highway

Major road

On-road cycle path*

Off-road cycle path*

*Source: DRC Cycleways of Dubbo Map



North Precinct

Land Use

Site boundary

Train line

Eridge crossing

Proposed highway

Major road

Public open space*

Private recreation*

Environmental*

Tourism *

Residential*

Mixed use / commercial *

Industrial*

Infrastructure*

Rural*

Agricultural use (zoned residential)

Crown land reserves (NSW Planning Portal)

*Source: DRC LEP 2022 Land Zoning Map

Local destinations

- 1 NRMA Dubbo Holiday Park
- 2 Riverdale Shopping Centre
- 3 Old Dubbo Gaol
- 4 Dubbo Visitors Information Centre
- 5 Dubbo Regional Theatre & Convention Centre
- 6 Western Plains Cultural Centre
- Dubbo North Public School
- 8 Dubbo Base Hospital
- Oubbo Private Hospital
- Charles Sturt Univeristy
- 111 TAFE NSW



North Precinct Built Form & Amenity

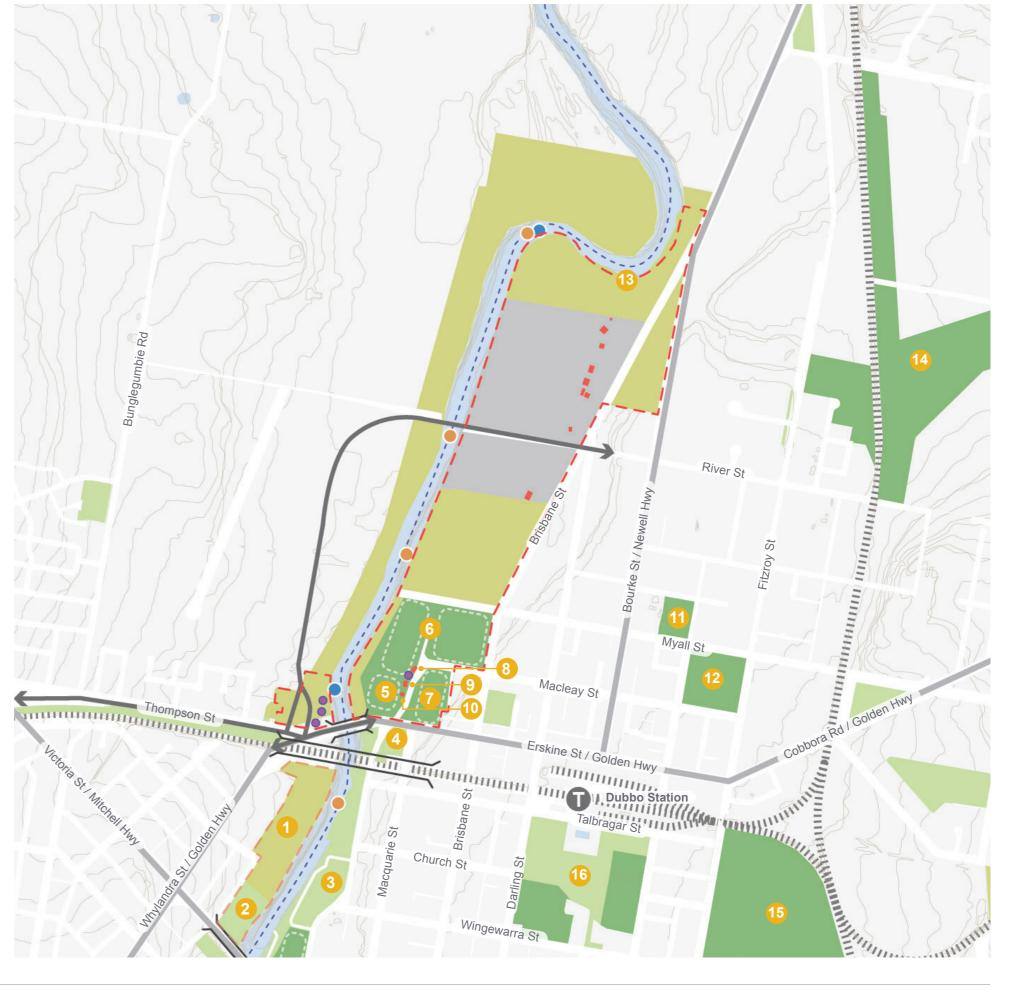


Amenities & recreation

- 1 Biddybungie Reserve
- Lion's Park West
- Ollie Robbins Oval
- Dubbo Farmers' Markets
- Netball courts x 15
- John McGrath Fields & Bob
 Dowling Ovals
- 7 Katrina Gibbs Fields
- 8 Dubbo Touch Association
- 9 Public toilet block
- 10 Dubbo Netball Association
- 11 Pump track



Barden Park



North Precinct Shade & Drainage

Site boundary

Train line

Bridge crossing

Proposed highway

Major road

Tree canopy

Shelter

Building

Key stormwater channel



South Precinct Vehicular Movement

Site boundary

Train line

Bridge crossing

Proposed highway

Major road

Secondary road

Internal road - sealed

Internal road - unsealed

Carpark

Site access

Signalised intersection





South Precinct Pedestrian Movement

Train line

Bridge crossing

Proposed highway

Major road

Secondary road

Internal road - sealed

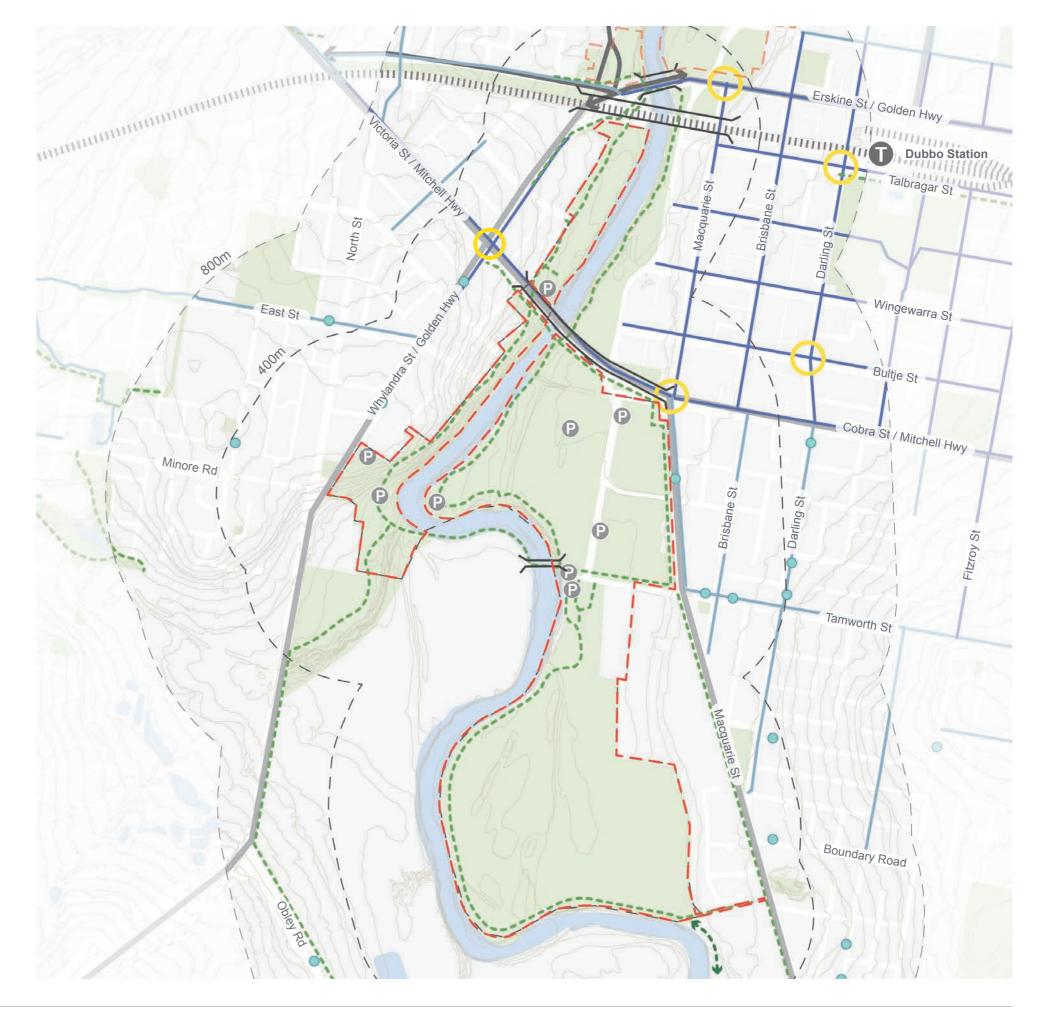
Off-road/riverfront access

Bus stop

Carpark

Signalised intersection

Walking catchment



South Precinct
Cycle Connectivity

Site boundary

Train line

 \longrightarrow Bridge crossing

Proposed highway

Major road

On-road cycle path*

Off-road cycle path*

Proposed on-road cycle path*

Proposed off-road cycle path

*Source: DRC Cycleways of Dubbo Map



South Precinct

Land Use

Site boundary

Train line

Bridge crossing

Proposed highway

Major road

Public open space*

Private recreation*

Environmental*

Tourism *

Mixed use / commercial *

Residential*

Industrial*

Infrastructure*

Crown land reserves (NSW Planning Portal)

*Source: DRC LEP 2022 Land Zoning Map

Local destinations

1 Taronga Western Plains Zoo

2 Dubbo Golf Club

Woolworths

4 Delroy High School

Yawarra Community School

6 Discovery Parks - Dubbo

7 Club Dubbo

8 Macquarie Club

Western Plains Tourist Park

NRMA Dubbo Holiday Park

Riverdale Shopping Centre

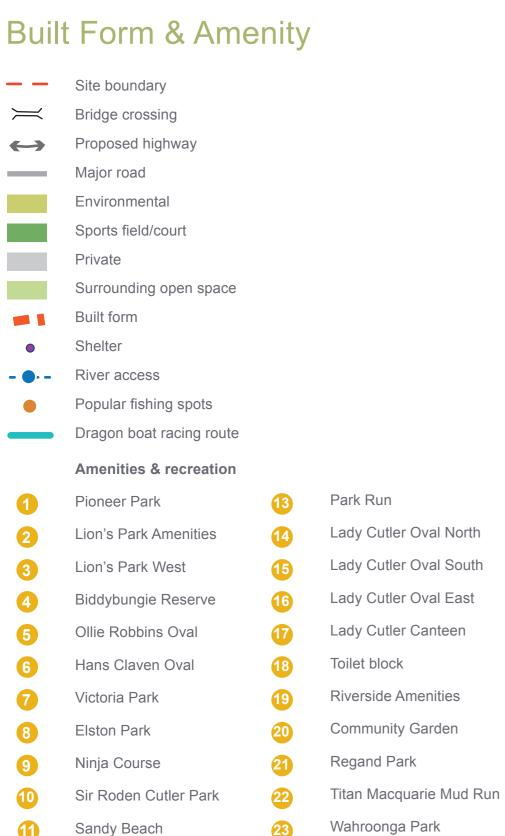
Old Dubbo Gaol

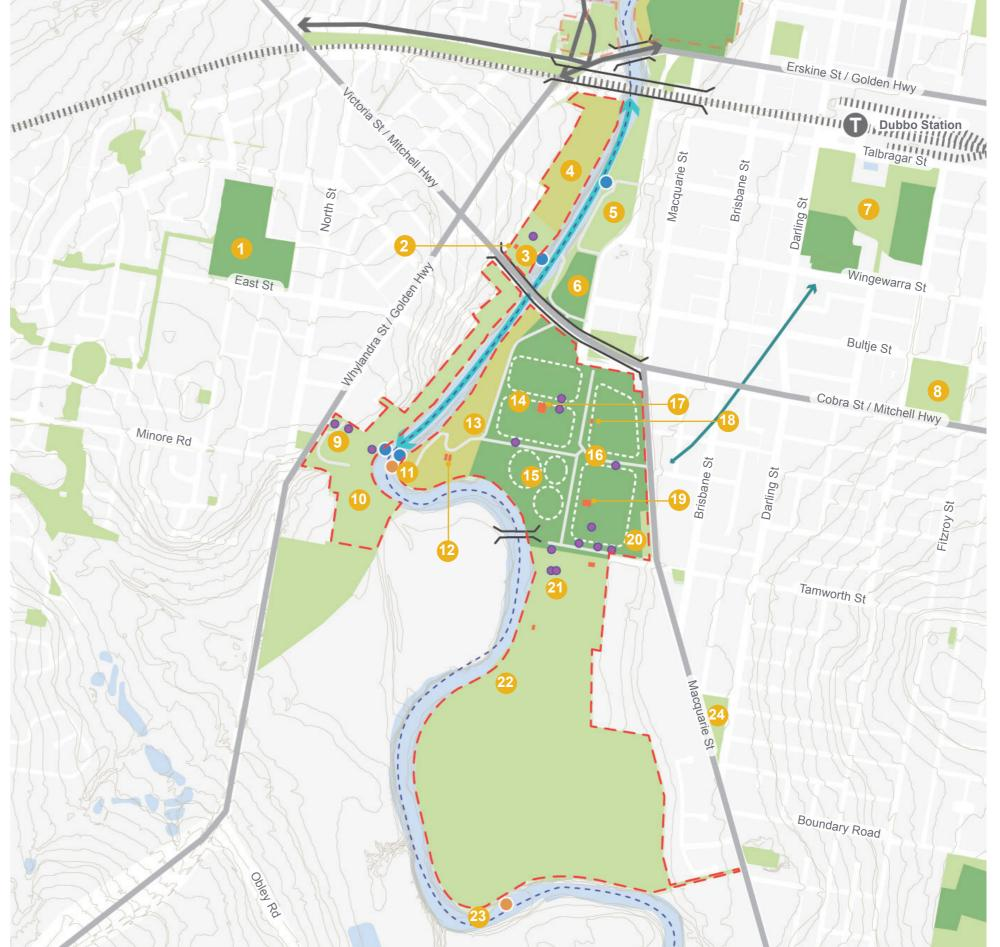
200 400 600 800m

- Dubbo Visitors
 Information Centre
- Dubbo Regional
 Theatre &
- Convention Centre
- Western Plains
 Cultural Centre



South Precinct





800m

Sandy Beach Amenities

South Dubbo Weir

South Precinct Shade & Drainage

Site boundary

III Train line

Bridge crossing

Proposed highway

Major road

Tree canopy

Shelter

Building

Key stormwater channel



North Precinct - Constraints

Site boundary

Future development boundary

Major road

Train line

Bridge crossing

Proposed highway

Private land

Lack of facilities / low surveillance / anti-social behaviour

Congested internal roads

Limited vehicular site access
Interface with busy road
Restricted access to riverfront

Existing sporting precinct at capacity

Interface with highway & bridge

Lack of shade

Future residential subdivision area

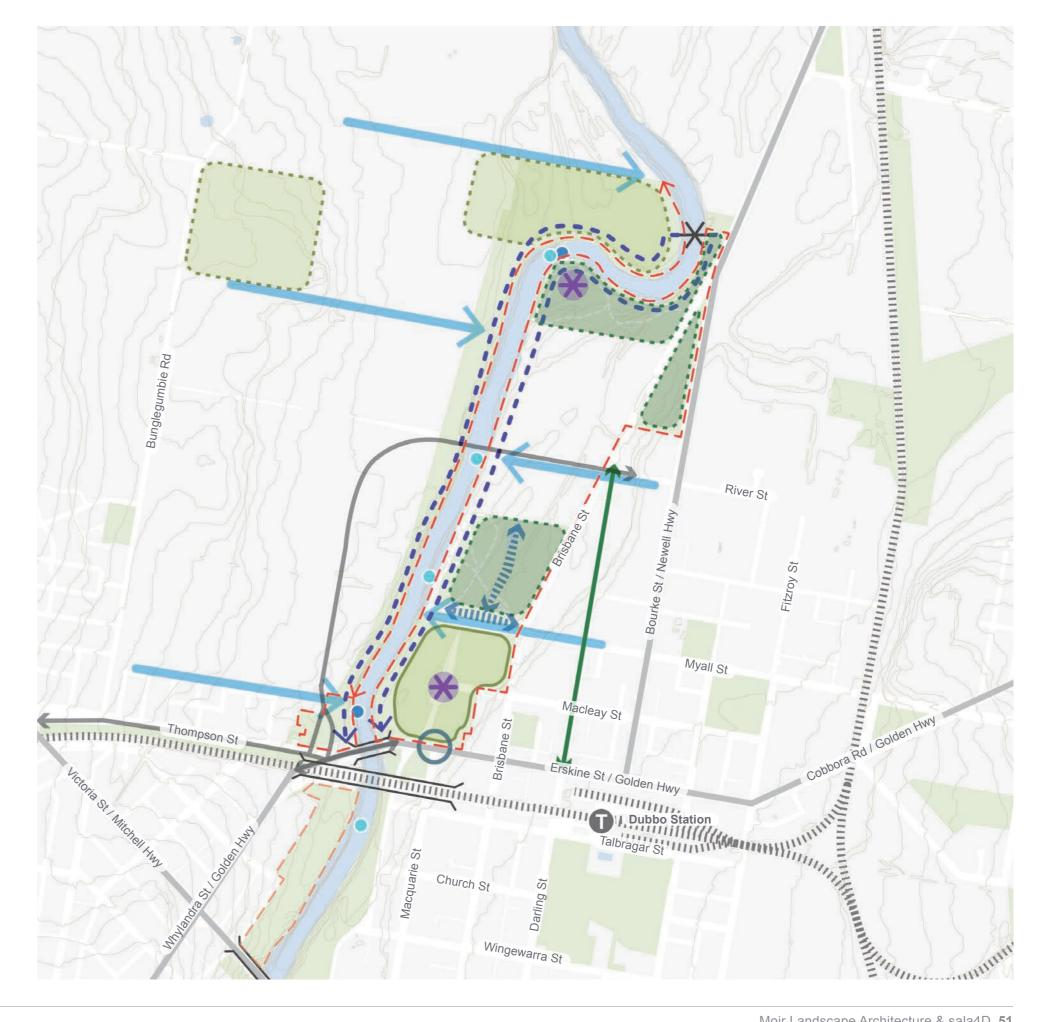
Flood planning area (DRC LEP 2022)



North Precinct -**Opportunities**

Site boundary Future development boundary Major road Train line Bridge crossing Proposed highway Potential passive recreation & parkland Potential sporting fields out of flood zone & near future development Existing sporting precinct to be retained / enhanced Key open space connections Potential riverfront connections Connection to existing cycle path Existing/future water sensitive areas 111111111 Potential wetland environment Existing signalised intersection Popular fishing spots - Improve access / amenity Enhance existing river access

Key activity zones - Improve access / amenity





Potential bridge crossing

South Precinct - Constraints

Site boundary Future development boundary Major road Train line Bridge crossing Lack of amenity / surveillance Existing sporting precinct at capacity Congested internal roads Limited vehicular site access Interface with busy road Lack of lighting along shared pathways Residential interface 111111111 Poor interface / pedestrian connectivity under bridge Lack of shade Flood planning area (DRC LEP 2022) Steep topography Fourth bridge (to be determined) Riverbank erosion



South Precinct - Opportunities

Site boundary Future development boundary Major road Train line шПш Bridge crossing Potential passive recreation & parkland Potential activity zones Existing sporting precinct to be retained / enhanced Key open space connections Connection to existing cycle path Existing/future water sensitive areas 111111111 Potential wetland environment Existing signalised intersection Popular fishing spots - Improve access / amenity Enhance existing river access Key activity zones - Improve access / amenity Potential parking areas Improve bridge crossings Improve connectivity to adjacent residential area Environmental expansion zone - riverfront walkway from Regand Park to Shibble's Bridge and environmental habitat





restoration in flood prone areas