

South Precinct - Wider Context

The plan for the Southern River Precinct identifies opportunities for enhanced recreation, connectivity and biodiversity. The plan aims to facilitate existing activity while catering to future needs and community aspirations.

Within the existing Lady Cutler Sports Precinct, the plan focuses on improved access and car parking, increased tree canopy and amenity upgrades. Improvements including revegetation, the upgrade of existing amenities and swimming access are identified at Sandy Beach.

The existing Regand Park is envisioned as a vibrant parkland that offers a range of active and passive recreation opportunities. More intensive uses are focused towards the north at Tamworth Street. while further south the park maintains an emphasis on environmental regeneration and passive recreation. Connection to First Nation's stories and community practices will be woven through the park in the form of interpretive signage, public artwork and cultural spaces.

To the west of Macquarie River at Sir Roden Cutler Park, the proposal includes access improvements for vehicles and pedestrians. The site's steep terrain is utilised as a key design feature, reflecting the park's historic role as a quarry site.

The plan includes the following key design moves:

- 1 Existing shared path to Ollie Robbins Oval (including future Events Precinct and Boardwalk)
- Upgrades to existing shared path and riparian corridor
- 3 Improved access and amenity at Sir Roden Cutler Park
- 4 Improved access and amenity at Sandy Beach
- Improved access and amenity at Lady Cutler Sports Precinct
- 6 Existing community garden
- Food truck hardstand area
- Improved access and amenity at North Regand Park
- 9 Improved access and amenity at South Regand Park
- 10 Proposed shared path along Macquarie Street
- Proposed shared path through future Miriam Development
- Improvements to existing shared path across existing footbridge to Taronga Western Plains Zoo

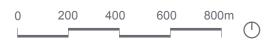




South Precinct

- 1 Proposed dog park at Sir Roden Cutler Park
- 2 Upgrades to Sir Roden Cutler Park including additional parking, fitness stair, terraced seating and play area.
- 3 Upgrades to existing shared path and riparian corridor
- 4 Existing shared path to Ollie Robbins Oval (including future Events Precinct and Boardwalk)
- 5 Pipe open drain and provide new carpark
- 6 Improved access and amenity at Lady Cutler Sports Precinct
- 7 Improved access and amenity at Sandy Beach
- 8 Regrading, revegetation and deflectors in areas of high erosion
- 9 Existing community garden
- 10 Existing area at North Regand Park
- 1 Proposed play space, amenities and lawn at North Regand Park
- 12 Proposed Eco Hub facility
- (3) Expansion of existing tree planting
- 14 Proposed wetlands
- 15 Open grassland with tree planting and walking trails
- 16 Event space
- Koala browse and endemic planting
- Picnic area adjacent to existing weir
- 19 Existing shared path connection to Macquarie Street
- Proposed shared path connection to future Miriam Development and Taronga Western Plains Zoo





Area 01 - Active Recreation



- 1 New sports amenities building
- 2 Pipe open drain and fill
- Carpark (approximately 130 spaces) to provide additional parking for Lady Cutler Sportsfields
- 4 Increased tree planting
- 5 Floodlighting for 2x fields
- Reconfigure existing path to create buffer from existing eroded river bank
- 7 Food truck hardstand area
- 8 Upgraded amenities
- 9 Improved vehicular circulation
- Retention and enhancement of riparian corridor vegetation communities
- 11 Existing Disc Golf Tees
- Regrading, revegetation and deflectors in areas of high erosion
- 13 Proposed carpark (75 spaces) to facilitate sporting precinct


Area 01 - Active Recreation





Carparking







ASIAN STREET

Area 02 - Regand Park Overall



- 1 Two way sealed entry road into Regand Park
- One way sealed loop road to provide equitable access to the river and parkland
- 3 River Red Gum planting along river corridor
- 4 Restoration of riparian vegetation communities
- 5 Extension of existing path to connect with future Miriam development
- 6 Series of wetland ponds to improve water quality and provide habitat for birds and wetland plant communities
- Picnic area with a series of shelters, tables, seating, BBQs and amenities with views over the river weir
- 8 Eco Hub facility for local environmental groups
- Walking trails to provide access to bushland for educational and revegetation programs
- Wetland boardwalks with views over the wetland system and bird hides for bird watching
- 11 Open parkland for picnicking and informal ball sports with amenities
- 12 Nature play and discovery park utilising natural elements
- 13 First Nations cultural riverside gardens
- 4 Learning/rest amphitheatres for outdoor classes and storytelling
- Open grassland to maintain open views from residences within Regard Park Estate
- 16 Koala browse and endemic planting
- 17 Event space
- 18 Improve river access for fishing and swimming
- 19 Replace exotic trees along river with endemic riparian species
- 20 Regrading, revegetation and deflectors in areas of high erosion
- 21 Retain and enhance existing storage shed
- Bushland revegetation areas
- 23 Dog off-leash area
- Formalised and inviting arrival into Regand Park

Area 03 - Regand Park North



- 1 Two way sealed entry road into Regand Park
- 2 River Red Gum planting along river corridor
- 3 Restoration of riparian vegetation communities
- 4 Existing picnic area and loop road
- 5 Existing building retained
- 6 Eco Hub facility buildings
- 7 Eco Hub greenhouses and agricultural plots
- Open parkland for picnicking and informal ball sports with amenities
- Nature play and discovery park utilising natural elements
- 10 First Nations cultural riverside gardens
- 11 Retain and enhance existing storage shed
- Dog off-leash area
- 13 Carpark

0 50 100 150 300m

Area 03 - Regand Park North



Area 03 - Regand Park North



Area 04 - Regand Park South



- One way sealed loop road to provide equitable access to the river and parkland
- 2 River Red Gum planting along river corridor
- 3 Restoration of riparian vegetation communities
- 4 Series of wetland ponds to improve water quality and provide habitat for birds and wetland plant communities
- 5 Picnic area with a series of shelters, tables, seating, BBQs and amenities with views over the river weir
- Walking trails to provide access to bushland for educational and revegetation programs
- Wetland boardwalks with views over the wetland system and bird hides for bird watching
- 8 Improve river access for fishing and swimming
- 9 Bushland revegetation areas

Area 04 - Regand Park South



Area 05 - Regand Park South



- One way sealed loop road to provide equitable access to the river and parkland
- 2 Amenities building
- Walking trails to provide access to bushland for educational and revegetation programs
- Open grassland to maintain open views from residences within Regard Park Estate
- (5) Koala browse and endemic planting
- 6 Event space
- 7 Bushland revegetation areas




Areas 02-05 - Regand Park

















Area 06 - Sir Roden Cutler Park



- Motion sensor bollard lighting along path for safety and passive surveillance
- 2 Triathlon stairs to connect path and playspaces and fitness activities
- 3 Playground reflecting the history of the quarry site and capitalising on the steep landform to include climbing elements, tunnels and slides
- 4 Sandstone terraced walls provide informal seating, picnic shelters and play opportunities
- 5 Access path from West Dubbo and Caravan Park
- 6 Retention and enhancement of riparian corridor vegetation communities
- 7 Dog off-leash area
- 8 Flexible hard stand for carparking and pop-up event catering
- 9 Upgrade amenities to improve accessible facilities
- 10 Provide EV charging stations within existing carpark

Area 06 - Sir Roden Cutler Park



Area 06 - Sir Roden **Cutler Park**















Area 07 - River Foreshore















North Precinct

The plan for the Northern River Precinct has been considered within a wider strategic context to develop a coherent and connected proposal. The plan aims to provide a continuous shared path loop along the riverbank that is connected by a series of bridge crossings.

The design identifies opportunities for enhanced biodiversity, connectivity, passive recreation and play. In addition to improving the existing sporting complex located off the Golden Highway, new active recreation opportunities are identified within the existing Police Paddock along Brisbane Street and across the river in the future North West Development Precinct. The structure plan for the North West is currently under review by Council and will be finalised separately to this Master Plan.

Connection to First Nation's stories and community practices will be woven across the site in the form of interpretive signage, public artwork and cultural spaces.

The plan includes the following key design moves:

- 1 Future North West Development Precinct under review by Council
- 2 Future bridge crossing and road network (shown indicatively)
- 3 Proposed shared path through enhanced riparian corridor
- 4 Improved access and amenity at Devil's Hole
- 5 Proposed pedestrian bridge to provide continuous loop
- 6 Enhanced park entry with picnic area and footbridge river crossing
- Rehabilitation and revegetation within existing reserve as required
- 8 Proposed shared path connection to Dubbo Regional Cycling Facility and Charles Sturt University
- 9 Existing private land
- 10 Proposed sports fields
- 11 Proposed picnic lawn and amenities
- Flying fox restoration and walking trails within revegetated area
- 13 Proposed carpark
- 14 Improved access and amenity at existing North Sporting Complex
- (5) Revegegation and upgraded shared path through Biddybungie Reserve
- 16 New amenities and upgraded play space at Lion's Park West
- Existing shared path to Ollie Robbins Oval (including future Events Precinct and Boardwalk)





Area 01 - North Sporting Complex




- (1) 'River Loop' shared pedestrian/cycle path
- 2 Improved vehicular circulation
- 3 Formalised carpark with linemarking
- 4 Shade tree planting
- Setention and enhancement of riparian corridor vegetation communities
- 6 Boardwalk connections over stormwater channel
- 7 Proposed pedestrian bridge to provide continuous shared path loop

Area 01 - Active Recreation













Area 02 - Police Paddock



- 1 Active recreation area
- Clubhouse and public amenities
- 3 Traveller rest stop and dog off-leash park
- 4 Tourist/traveller rest area with vehicular carparking and RV/trailer parking, shelters, seating, BBQs and dump point
- Walking/cycle/horse riding trails for local riders and travellers to reflect the history of the police horses within the paddock
- 6 Bat (flying fox) restoration area
- 7 Enhance and naturalise existing drainage swale
- 8 Formalise portage around weir for kayaks
- 9 'River Loop' shared pedestrian/cycle path
- Retention and enhancement of riparian corridor vegetation communities
- 11 Boardwalk connections over stormwater channel
- Proposed pedestrian bridge to provide continuous shared path loop
- 13 Retain existing vegetation across the area

Area 02 - Police Paddock



Area 02 - Police Paddock














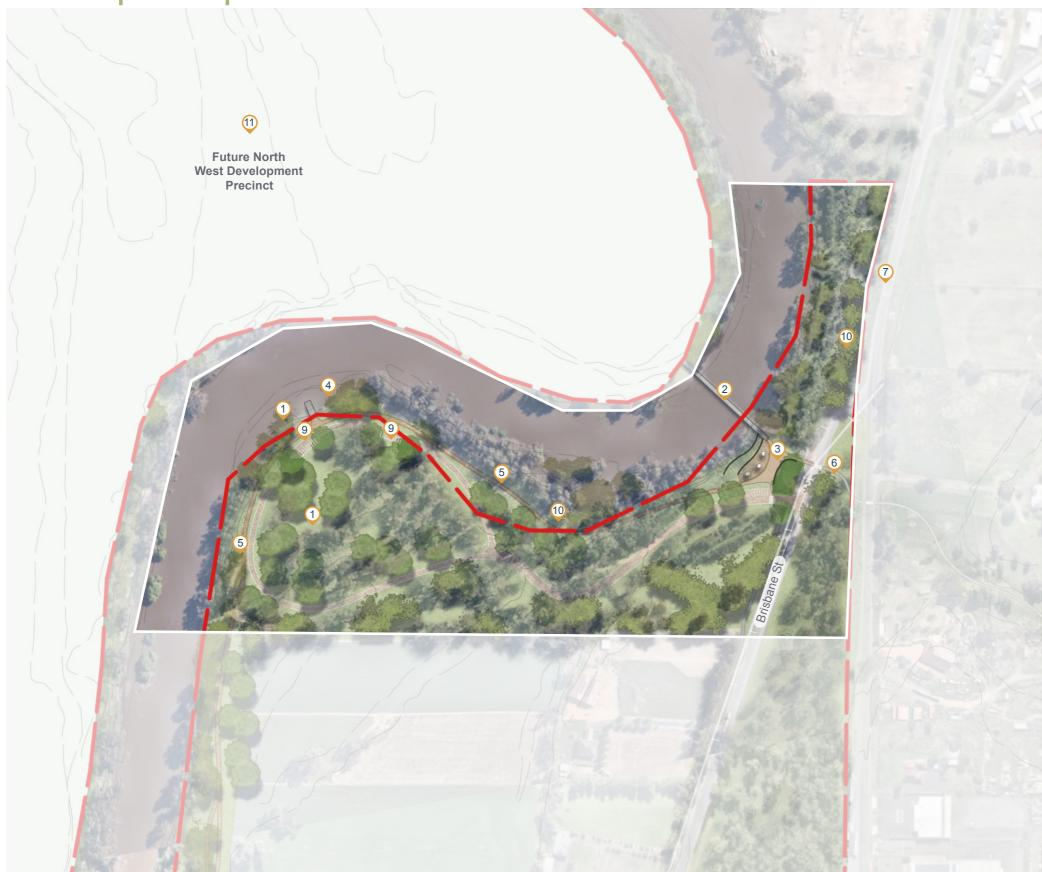








Area 03 - Devil's Hole & NW Open Space



- 1 Passive recreation area and off-leash dog beach
- 2 Pedestrian bridge crossing creating continuous river loop
- 3 Picnic area with BBQs, shelters, seating and amenities
- 4 Pontoon
- (5) 'River Loop' shared pedestrian cycle path (currently private property adjacent to Devil's Hole)
- 6 Cycle/Pedestrian path to link with Dubbo Regional Cycling Facility
- Signage indicating rest stop along Brisbane Street restricting large trucks
- 8 Shaded carpark
- Retention and enhancement of riparian corridor vegetation
 communities
- 10 Revegetated river parkland
- 11 Future North West Development Precinct under review by Council

Area 03 - Devil's Hole & NW Open Space



Area 03 - Devil's Hole & NW Open Space

















Area 04 - Biddybungie Reserve



- 1 Upgrade existing path to be upgraded to concrete
- Tree planting to create open woodland and reinstate vegetation along river bank
- 3 Off-road carpark (20 spaces) to facilitate access to Biddybungie Reserve
- On-street 90 degree parking (15 spaces) adjacent to Lion's Park West Playground
- 5 Enhanced amenity and access at Lion's Park West
- 6 Retention and enhancement of riparian corridor vegetation communities
- 7 Native street tree planting along Stonehaven Avenue
- 8 Interpretative signage

Area 05 - Lion's Park West



- 1 Upgrade existing path to shared pathway with inclusion of seating
- Tree planting to create open woodland and reinstate vegetation along river bank
- 3 Off-road carpark (20 spaces) to facilitate access to Lion's Park West
- 4 Upgrade Lion's Park West Playground
- 5 Replace existing amenities building
- Retention and enhancement of riparian corridor vegetation communities
- 7 Native street tree planting along Stonehaven Avenue
- 8 Existing boat ramp
- 9 Pontoon
- On-street 90 degree parking (15 spaces) adjacent to Lions Park Playground

0 50 100 150 300m

Area 04-05 - Biddybungie Reserve and Lion's Park





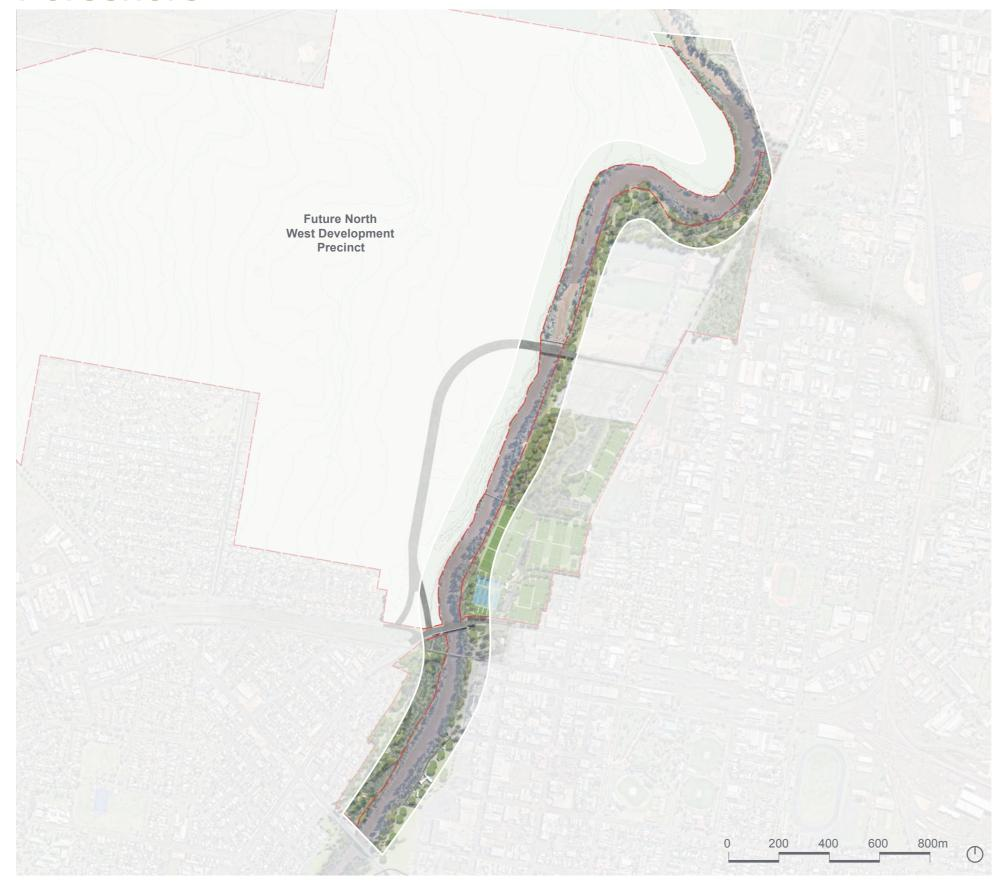








Area 07 - River Foreshore











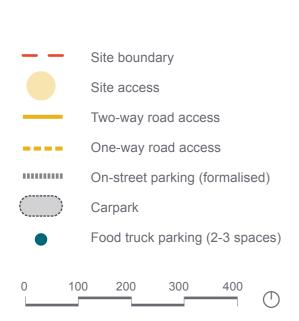


Vehicular Access -Lady Cutler

The Macquarie River Master Plan aims to resolve current traffic and safety concerns, particularly within the existing sporting precincts. The following diagram recommends vehicular access improvements within Lady Cutler Oval, subject to recommendations of a traffic engineer.

The proposed plan includes formalised parking for approximatley 440 car spaces across the following areas:

- 1 Proposed carpark approx. 130 spaces
- 2 Existing carpark approx. 30 spaces
- 3 Existing carpark approx. 85 spaces
- 4 Existing carpark approx. 30 spaces
- 5 Proposed 90 degree on-street parking approx. 45 spaces total
- 6 Existing carpark approx. 25 spaces
- 7 Proposed carpark approx. 75 spaces
- 8 Existing carpark approx. 20 spaces





Vehicular Access - North Sporting Complex

The following diagram recommends vehicular access improvements within the North Sporting Complex, subject to recommendations of a traffic engineer.

The proposed plan includes formalised parking for approximatley 240 car spaces and 5 trailer/RV spaces across the following areas:

- 1 Proposed carpark approx. 40 car spaces; 5 trailer/ RV spaces
- 2 Formalised on-street 90 degree carpark approx. 30 spaces
- 3 Proposed on-street parallel parking approx. 10 spaces
- 4 Formalised on-street 90 degree carpark approx. 60 spaces
- 5 Proposed carpark expansion approx. 100 spaces





Pedestrian and Cycle Movement - South

A primary focus of the Master Plan is to increase accessibility for pedestrians and cyclists. The Master Plan proposes an expansive network of shared paths linking with existing networks to provide continuous loops throughout the Macquarie River corridor and surrounding area. The following diagram identifies a shared path and pedestrian network within the Southern River Precinct and surrounding connections to key destinations.

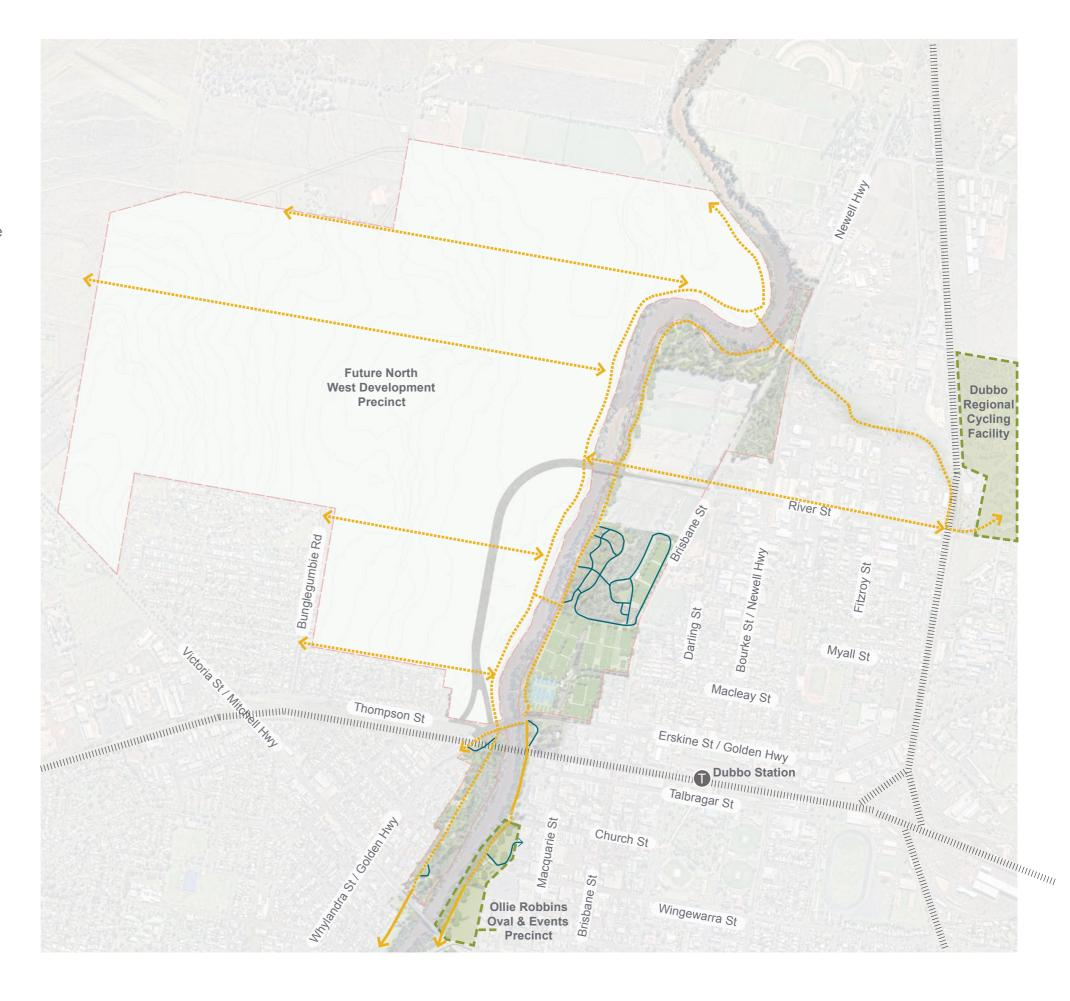




Pedestrian and Cycle Movement - North

The following diagram identifies a shared path and pedestrian network within the Northern River Precinct and surrounding connections to key destinations. Indicative major green shared path connections are also identified within the future North West Development Area. The structure plan for the North West Area is currently under review by Council and will be finalised separately to this Master Plan.





Proposed Amenity

The proposed Macquarie River Master Plan offers a wide range of facilities including active recreation, trails, carparks, playgrounds, picnic areas and amenities buildings.

The Master Plan provides the following:

Proposed Item	Quantity
Active recreation*	10 ha
Trails*	28km
Carparking spaces*	680
RV/trailer parking spaces	5
Playgrounds	3
Picnic areas	5
Amenities buildings	7
Off-leash Dog Park	2
Footbridge river crossing	3

^{*}Includes minimum calculations for the Future North West Development Precinct, currently under review by Council.



Introduction

Purpose of the Study

Through the delivery of the Macquarie River North and South Precincts Master Plan, Dubbo Regional Council is committed to achieving the best outcome based on the most accurate data to determine the needs of the community. The implementation of the plan is intended to be an ongoing process that will adapt to ongoing community needs, rather than working to a predetermined timeframe.

The purpose of this study is to provide a highlevel assessment of open space and recreation opportunities within the Dubbo region, and understand the community demand now, and into the future. The development of the Landscape Master Plan has focused on the provision of sporting fields within the Macquarie River foreshore area without a clear understanding of future demands and opportunities within the wider region.

This study has been prepared as an appendix to the Macquarie River North and South Precincts Master Plan Report and is intended as a brief overview of existing and future demands for open space and recreation opportunities within the Dubbo Regional Local Government Area (LGA). In addition to this document, the Dubbo Regional Council Chief Executive Officer will produce a report at the same Ordinary Meeting of Council, at which the Draft Master Plan will be considered. The report will detail all available Council owned or administered land that could be used for passive open space and sporting fields, in order to best inform Councillors and the community on current and future demands considerate of population projections and future development within the Dubbo region.

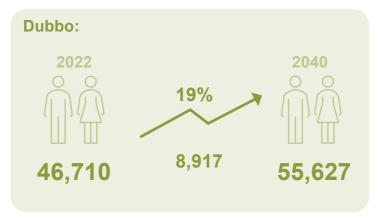
Growth of the Dubbo Region

The Dubbo Regional LGA includes the city of Dubbo, the town of Wellington and the villages of Geurie, Wongarbon, Stuart Town, Mumbil, Ballimore, Elong Elong and Eumungerie. The LGA occupies an area of 7,536km2 across the central western plains of NSW. The 2020 Local Strategic Planning Statement prepared by Dubbo Regional Council identifies the region as a key strategic centre for inland NSW and anticipates considerable growth and transformation over the next two decades.

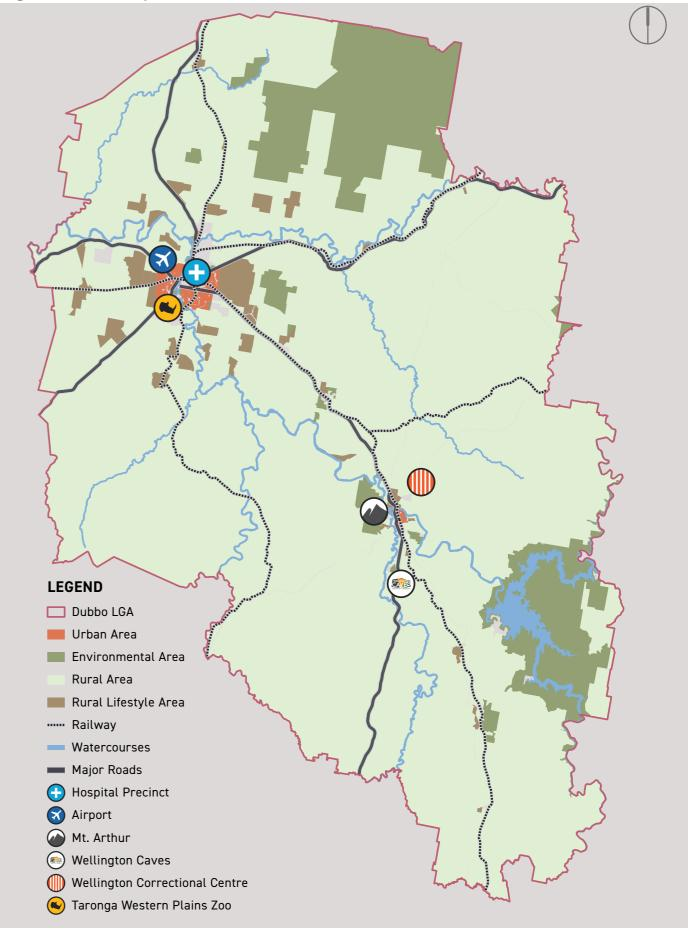
The population for the LGA is expected to grow from approximately 56,000 in 2022 to around 65,000 in 2040, of which approximately 84% are located in the city of Dubbo.

Dubbo's projected population growth needs to be sustainably planned to ensure the adequate provision of infrastructure and services. The sufficient provision of accessible and equitable open space, including both active and passive recreation should be considered to maintain a liveable, healthy and climate resilient city.









Excerpt from Local Strategic Planning Statement, DRC (2020), p.9

Existing Open Space Provision

Existing Dubbo Open Space Network

Dubbo LGA's existing open space network is distributed across the region in the form of sporting facilities, public parks and landcare reserves. Dubbo Regional Council's strategic documentation has predicted a shortfall in the passive open space offering for the region, and an even greater deficit in its sporting fields and facilities offering in the wake of a steadily growing population.

The location of existing public open space and recreational facilities within Dubbo City is identified in the analysis diagrams in Chapter 03 of this report. The following sections provide a current breakdown of open space that is managed by Council within the Dubbo Regional LGA.

Existing Sporting Facilities

Within the Dubbo Regional LGA, sporting facilities are recognised as areas where active recreational activities occur, generally in the form of organised sport. These areas include synthetic and turf surfaces, as well as supporting facilities.


Total area of sporting facilities, 2022:



Existing Public Parks

Within the Dubbo Regional Council LGA public parks refer to areas that are set aside for passive recreation. These are categorised as Regional, District, local or general infrastructure, according to the level of amenity, accessibilty and size and quality. Facilities include playgrounds, skateparks, kiosks, amenities, pathways/cycleways, BBQs and lawn areas.

Total area of public parks, 2022:



Landcare Reserves

Landcare reserves are protected environmental areas managed by Council for their biodiversity value, water quality management and opportunities for research and learning. These spaces may offer low impact passive recreation opportunities and may be co-located with public parks. Features include native bushland, trees, water features, pathways, carparking and amenities.

Total area of Landcare reserves, 2022:



Macquarie River Foreshore

Both the north and south precincts of the Macquarie River foreshore area contain existing sporting complexes that include turf fields, netball courts, parking and amenities that service a number of sporting groups.

The table on the following pages provides a current breakdown of the sporting clubs associated with the Macquarie River North and South Precincts. As member intake continues to rise, the clubs have expressed concern over increasing pressures on current sporting facilities. As well as providing new active recreation areas, the Macquarie River North and South Precincts Master Plan identifies opportunities to improve the capacity and quality of existing sporting areas through moves such as a rationalised vehicular and pedestrian network, increased and formalised car parking, additional lighting and new club facilities. In addition to this, it is recommended that further investigation be undertaken to determine opportunities for new and improved sporting facilities within the wider Dubbo region.

Dubbo Region Sporting Club Statistics 2022

Sporting Club	Category	Member No.	Training Location	Competition Location	Pre-season Training Location	Notes
Dubbo Rhinos Rugby Club	Seniors	65	Katrina Gibbs Oval	Apex Oval main field	Katrina Gibbs Oval	
Dubbo Rugby Club	Total	152	Victoria Park No. 2/3 Oval	Victoria Park No. 1 Oval	Barden Park	
	Juniors	32				
	Seniors	120				
Dubbo Junior Rugby Club	Total	290	Victoria Park No. 2/3 Oval	Victoria Park No. 2/3 Oval	St Johns College	Running at capacity for training on a Monday, Tuesday and Thursday for training at Victoria Park. Running at capacity for wallas on a Friday night at Victoria Park
	Juniors	160				
	Wallas	130				
Dubbo District Football Association	Total	2351	Seniors - Lady Cutler East, Hans Claven Oval, Pioneer Oval	Seniors (winter) - Lady Cutler and Riverside (Pavans) Seniors (summer) - Lady Cutler East	Seniors - Hans Claven Oval, Lady Cutler East and Riverside (Pavans)	Running at capacity for senior training given have access to limited sporting ovals with lighting. Some clubs are training with 5 teams on one field. Lady Cutler East is overused all year round due to winter training and summer competition
	Junior 5-12	1340	Juniors - Riverside (Pavans), Lady Cutler East, Hans Claven, Pioneer Oval, Lady Cutler, Lady Cutler South	Juniors - Lady Cutler, Riverside (Pavans), Lady Cutler East and Lady Cutler South)		
	Youth 13-18	450				
	Senior 19+	561				
Dubbo District Junior Cricket Association	Total	547	Lady Cutler, Riverside (Pavans), Lady Cutler South, John McGrath Oval, Bob Dowling Oval, South Dubbo Oval Lady Cutler West and East Nets, Bob Stroud Nets, Dave Martin Nets	Lady Cutler, Victoria Park 2 &3, Riverside (Pavans), Lady Cutler South, John McGrath Oval, Bob Dowling Oval, Jubilee Oval, Pioneer Oval Wellington	Lady Cutler West and East Nets, Bob Stroud Nets, Dave Martin Nets	
	Juniors	450				
	Master and Junior Blasters	97				
Dubbo District Cricket Association	Total	414	Lady Cutler, Riverside (Pavans), Lady Cutler South, John McGrath Oval, Bob Dowling Oval, South Dubbo Oval Lady Cutler West and East Nets, Bob Stroud Nets, Dave Martin Nets	Lady Cutler, Victoria Park 1,2 &3, Riverside (Pavans), Lady Cutler South, John McGrath Oval, Bob Dowling Oval	Lady Cutler West and East Nets, Bob Stroud Nets, Dave Martin Nets	
	Senior teams	27				
Dubbo Netball Association	Total	1537	Nita McGrath Netball Courts	Nita McGrath Netball Courts		No further opportunity to expand hard courts at their current location. Currently not at capacity but in previous years have been close to capacity.
	Junior teams	116				
	senior teams	48				

Dubbo Region Sporting Club Statistics 2022

Dubbo CYMS RLFC	Total	80	Apex Oval Outer Fields	Apex Oval main field	Bob Dowling Oval and Pioneer Oval	
	Juniors	25				
	Seniors	55				
Dubbo Macquarie Raiders RLFC	Total	111	Apex Oval Outer Fields	Apex Oval main field	John McGrath Oval	
	Juniors	31				
	Seniors	88				
Goannas Western Women's Rugby League	Total	115	Apex Oval Outer Fields, Jubilee Oval and South Dubbo Oval	Apex Oval	NA	
	Juniors	75				
	Seniors	60				
South Raiders JRLFC	Total	357	Apex Oval Outer Fields	Apex Oval Outer Fields & Jubilee Oval	Katrina Gibbs Oval, John McGrath Oval & Jubilee Oval	
	Juniors	357				
St Johns JRLFC	Total	517	Apex Oval Outer Fields	Apex Oval Outer Fields & Jubilee Oval	Jubilee Oval and Bob Dowling Oval	At capacity for training across Apex Oval Outer Fields and Jubilee Oval on a Wednesday and Friday.
	Juniors	517				
Dubbo District Junior Rugby League Association	Total	1654	Apex Oval Outer Fields	See above St Johns & South Raiders	NA	Dubbo District JRL includes St Johns 517, Narromine 239, Nyngan 169, South Dubbo 357, Warren 113, Wellington 109 and Cobar 150. Each week games are played acros the various towns. Dubbo some weeks are at capacity for competition on the Apex Oval Outer Fields
	Juniors	1654				
Dubbo Triathlon Club	Total	41	Dubbo Aquatic Leisure Centre & Dubbo Regional Cycling Facility	Ollie Robbins Oval	NA	
	Juniors	9				
	Seniors	33				
Dubbo Cycle Club	Total	159	Dubbo Regional Cycle Facility	Dubbo Regional Cycle Facility		
	Seniors	113				
	Juniors	46				
Dubbo Ultimate Frisbee Federation	Total	100	South Dubbo Oval	South Dubbo Oval	NA	
	Juniors	10				
	Seniors	90				
Dubbo Junior AFL Club	Total	90	South Dubbo Oval	South Dubbo Oval	South Dubbo Oval	
	Juniors	90				
Dubbo Demons AFL Club	Total	86	South Dubbo Oval	South Dubbo Oval	South Dubbo Oval	
	Seniors	86				

Dubbo Region Sporting Club Statistics 2022

Dubbo Touch Association	Total	1836	John McGrath Oval, Katrina Gibbs Oval & Bob Dowling Oval	Summer Seniors & Juniors - John McGrath Oval, Katrina Gibbs Oval & Bob Dowling Oval Winter - Katrina Gibbs Oval	NA	Dubbo Touch junior competition is at capacity as increased by 200 junior players from 2021 to 2022. Teams had to be turned away. Dubbo Touch mixed competition is getting close to capacity in summer and is a capacity for winter on a Monday. John McGrath Sports Lighting project will allow expansion of the junior and senior competition.
	Juniors	792				
	Seniors	1044				
Dubbo OZ Tag			NA	Katrina Gibbs Oval & Apex Oval Outer Fields	NA	Oz Tag is a new club to Dubbo. Finding a sporting oval to run their competition was challenging. They are having to play across two different locations based on availability.
Dubbo City Softball Association	Total		Jubilee Oval	Jubilee Oval	Jubilee Oval	
Dubbo Athletics Club	Total	262	Barden Park	Barden Park	Barden Park	

Future Open Space Planning

Dubbo Regional LGA

In the context of a growing community, it is important that opportunities for future open space developments are identified and are planned and developed in a way that fulfils the needs of the community. Both private open space developments as well as public developments will be required.

At present, the total minimum area of planned additional open space known to Council is approximately 150 ha, this includes sporting facilities, passive recreation, and potential environmental reserves. Opportunities for new open space offerings have been identified in Urban Release Areas, as well as councils ongoing commitment to improving existing open space.

Macquarie River Foreshore

The Macquarie River North and South Precincts Master Plan identifies an opportunity to strengthen open space provision within future development areas planned for West Dubbo. Within the future North West Development Precinct, the Plan identifies a minimum area ranging from 44-60 hectares of public open space, including parks, urban landcare reserves and active recreation. The structure plan for this area is currently under review by Council and will be finalised separately to this Master Plan.

In addition to the upgrade of existing infrastructure, the Macquarie River North and South Precincts Master Plan identifies opportunity for new facilities, including playgrounds, picnic areas and amenities buildings, as well increased accessibility, and capacity through improved vehicular, pedestrian and cycling access. capacity through improved vehicular, pedestrian and cycling access. The master plan includes a minimum of 10ha of active recreation, with opportunity to expand existing sporting complexes across the two precincts. The proposal aims to cater for growing demands for existing sporting clubs located on the site, alongside the consideration of site constraints, such as flooding and environmental conservation, and Dubbo's wider strategic context.

Proposed Macquarie River North-West Precinct

