
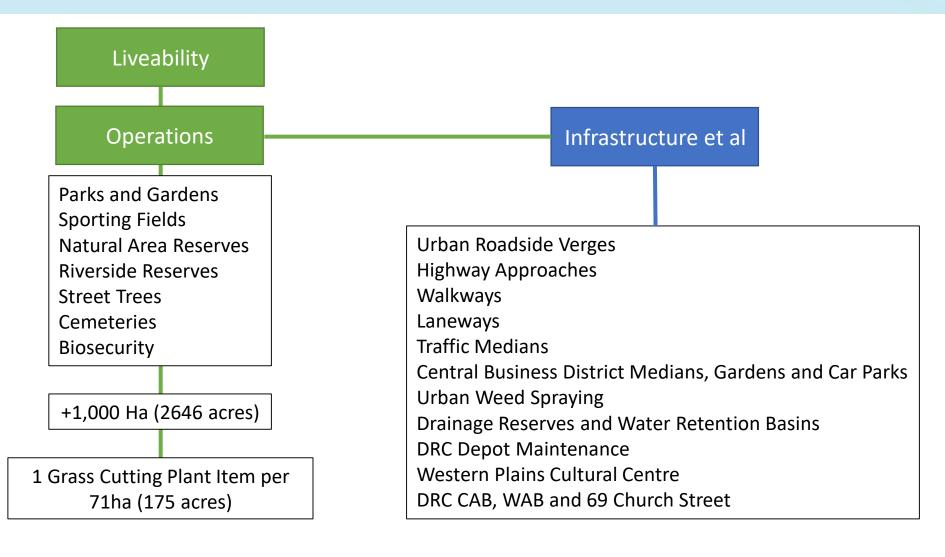
City Presentation: Priorities, People, Plant and Places.





Liveability Operations – Scope of Works





Liveability Operations Mowing Plant - Dubbo

The Mowing Crew







Central Parks








Slashing



Small Parks and **Traffic Medians**



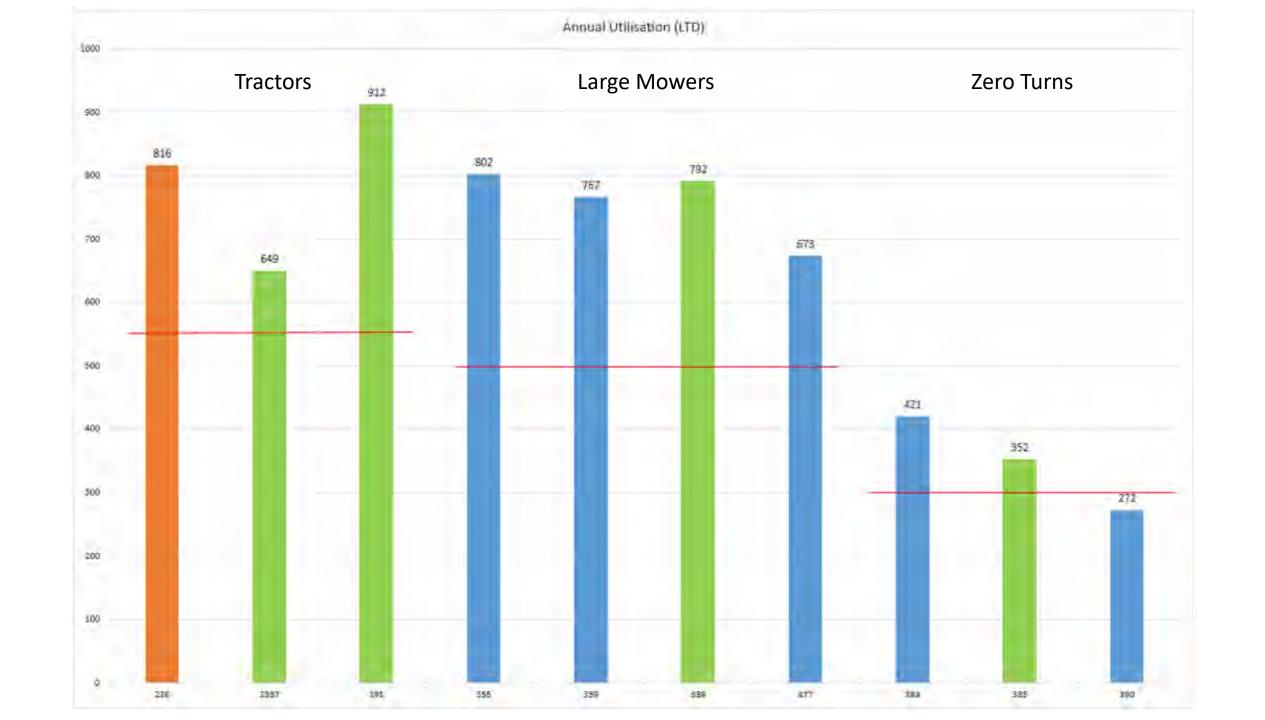
Elizabeth Park

Sporting









Liveability Assets



Liveability Parks and Reserves In Wellington town (17)





Liveability Assets - Villages











- + Wongarbon
- + Eumungerie
- + Rawnsonville
- + Brocklehurst

Liveability Operations – Dubbo Mowing (~1000 ha of Open Space)





Biddybunge

3 Days / 5 staff / 128 Staff Hours

LH Ford Bridge to Sir Roden Cutler 1.5 Days / 4 staff / 51 Staff Hours

Sir Roden Cutler to Highway
0.5 Day / 3 staff / 13 hours Staff Hours

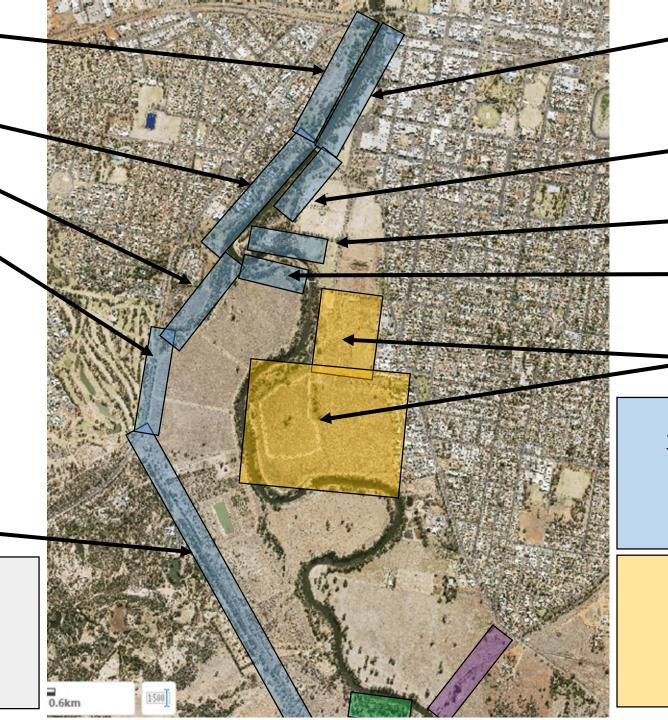
Peak Hill Road 1 Day / 4 staff / 34 Staff Hours



Obley Road
1 Day / 3 staff / 26 Staff Hours

Total River Mowing Cost

Total Days = 17 Days
Total Staff Hours = 411 hours



Riverbank Park

1 Day / 4 staff / 34 Staff Hours

Sandy Beach to Ollie Robbins

1 Day / 4 staff / 34 Staff Hours

Sandy Beach to Tamworth

1 Day / 4 staff / 34 Staff Hours

Sir Roden Cutler to Tamworth

0.5 Day / 2 staff / 9 Staff Hours

Regand Park

6 Days / 1 staff / 48 hours

Tracker Riley Mowing Overview

Total Days = 11 Days
Total Staff Hours = 363 hours



Regand Park Slashing

Total Days = 6 Days
Total Staff Hours = 48 hours

River Reserve Slashing (240 ha = 48 Victoria Parks)





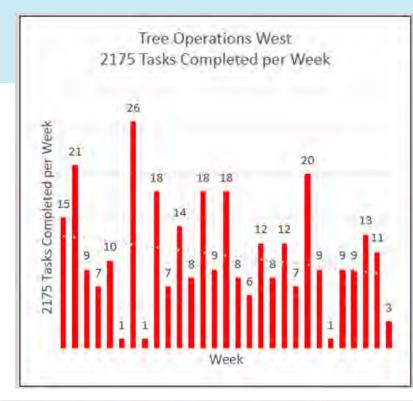


Street Tree Watering





Current Tree Watering Rotation = 500+ trees



Trees West – CRM Tracker @ 13 November 2021



Inspections Completed this year

581

Actions Completed this year

300

Average Actions closed per week

8.50

Inspections Open

4

Actions Open

9

Actions older than 90 Days

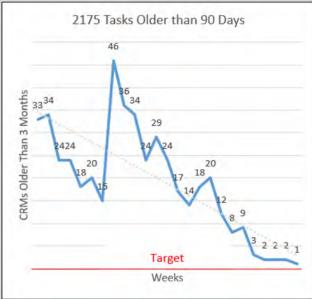
1

Average days to close Inspection

32.45

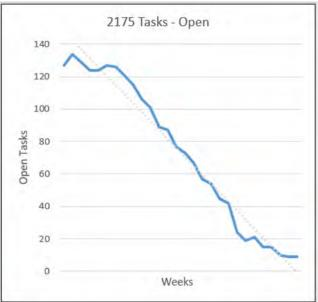
Average Days to close Action Task

89.51









Dubbo Regional Council Cemeteries

Maintained from Dubbo (7)

Hawthorne Street Depot to:

New Dubbo (11.06ha) Old Dubbo (8.04ha) Pioneer (1.65ha)

Rawsonville (0.3ha): 20kms Wongarbon (7.6ha): 20kms Eumungerie (0.5ha): 31kms Ballimore (3.9ha): 35kms

Total Area: 33ha

Maintained from Wellington (11)

Wellington to:

Bodangora (1.9ha) Curra Creek (0.4ha)

Holy Family (0.5ha)

Pioneer (0.4ha):

Euchareena (1.3ha): 52kms Stuart Town (3.4ha):

Yeoval (3.8ha): 42kms

Geurie (2.6ha): 23kms Elong Elong (1.6): 70kms

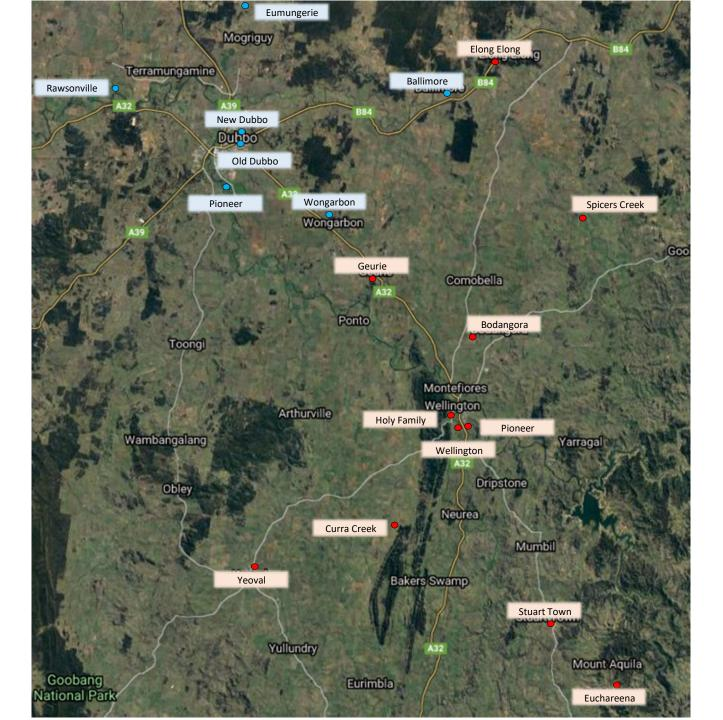
Spicers Creek (3.1ha): 42kms

Wellington (9.6ha):

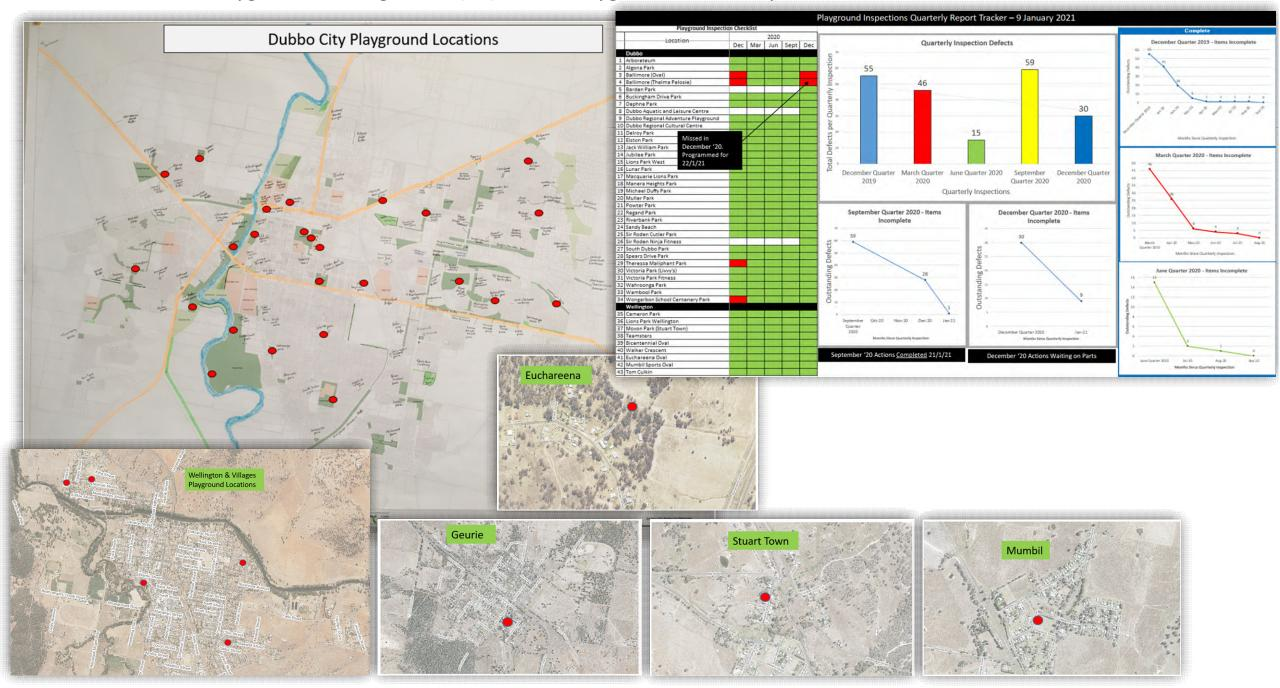
Total Area: 29ha

62 Hectares

407kms of driving to get to and from base.



Playground Management (43) + Non-Playground Asset Inspections and Defect Resolution






Biosecurity – Pest and Weed Management









Weeds Action Plan (WAP)



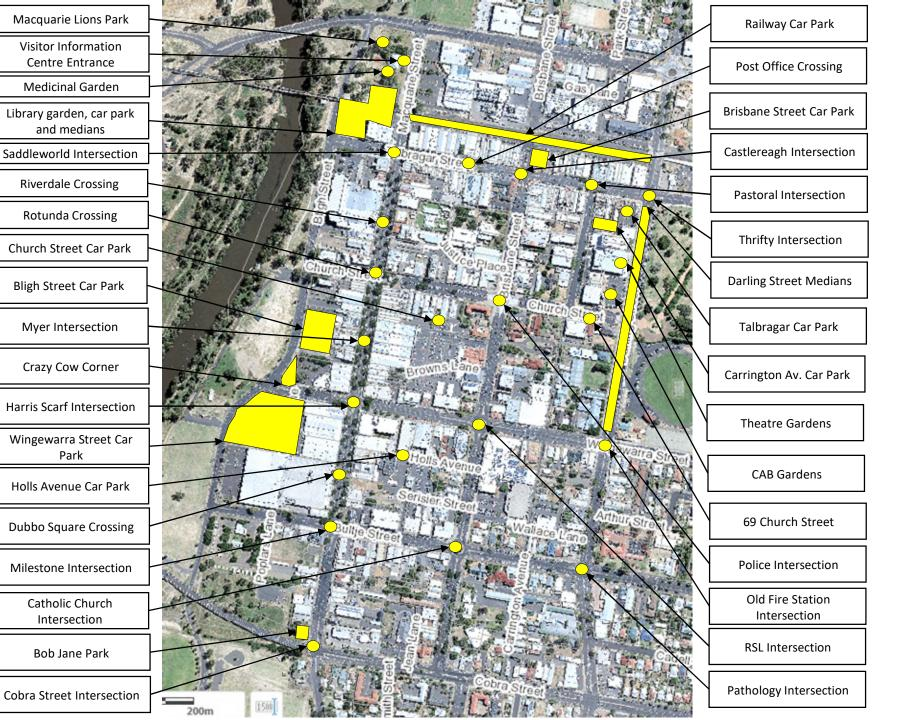
Urban Weed Spraying

Additional Council Assets

Liveability Operations **CBD Sites**

35 Separate 'assets' to maintain.

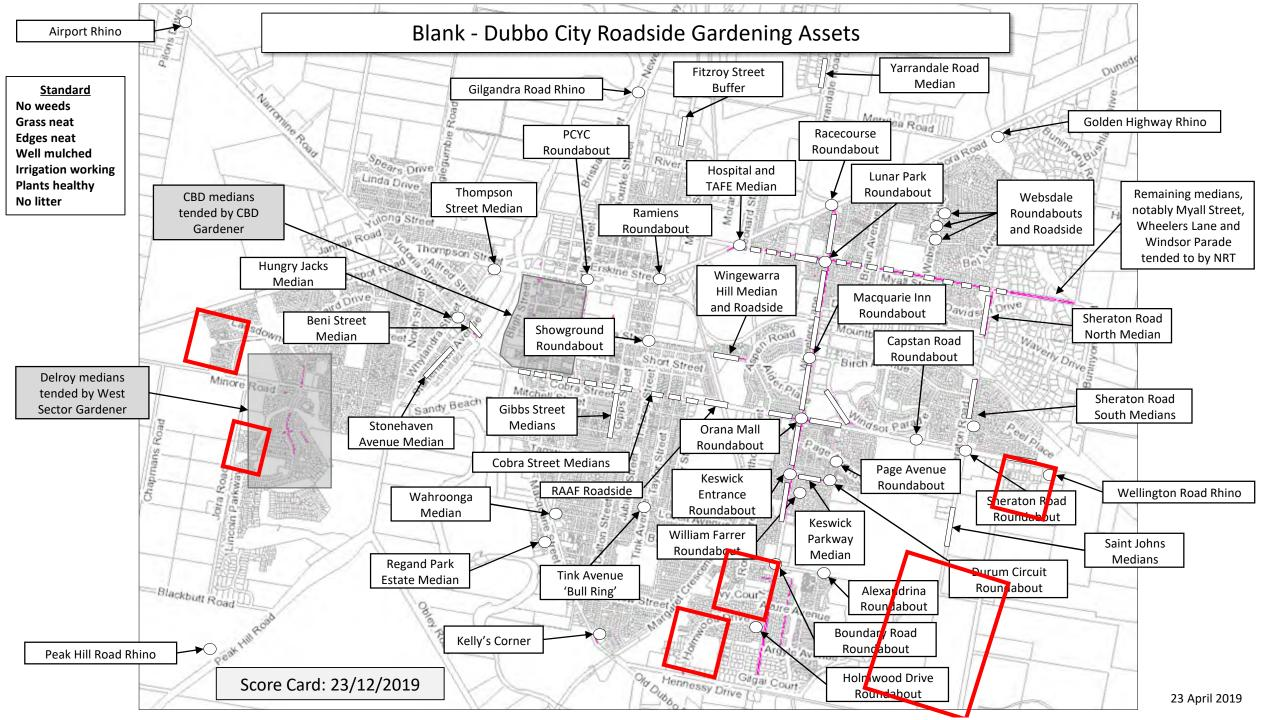
Park



Traffic Medians: 100,000+ Square Metres in Dubbo alone







Case Study: South Lakes

Traffic Medians /
Roundabouts = **34**

Walkway Gardens = 8

Drainage

12 hectares and 64 Garden beds

